

7212 Pouts 21 Lyong Naw York 14490

7312 Route 31, Lyons, New York 14489 Telephone (315) 946-7200 Fax (315) 946-7205 waynecountyNYsoilandwater.org

June 18, 2021

### Dear Partnering Agencies:

On June 2, 2021, the District's Board of Directors reviewed the findings of the Coordinated Review process for the Blind Sodus Bay Western Bluff Process and Declared Negative Declaration on a Type 1 project noting considerations from NYSDEC and NYSOGS regarding regulations considerations for the current design. This information was immediate shared with the design team with MRB Group and is being looked and reviewed through the permitting process and 90% design.

In the attached information you will find a complete SEQR Review packet for this project. A notice of ENB has been filed and a 30 day comment period will commence with the posting of the publication.

If you have any specific questions, would you please reach out to me at <u>Lindsey@WayneNYswcd.org</u>.

Sincerely,

Lindsey M. Gerstenslager, District Manager

Wayne County Soil & Water Conservation District

C: Wayne SWCD, Board of Directors

MRB Group: Shawn Bray Project Manager

MRB Group: David Doyle, Vice President

### $\textbf{The ENB SEQRA Notice Publication Form} \cdot \textit{Please check all that apply}$

<b>Deadline</b> : Notices must be r	eceived by 6 p.m. Wednesd	ay to appear in the following V	Vednesday's ENB
Negative Declaration -	Type I	Draft EIS	
Conditioned Negative	Declaration	with Public Hearing Generic	
Positive Declaration		Supplemental	
		E: 1 ETG	
Draft Scope with Public Scoping	Session (optional)	Final EIS Generic	
Final Scope	-	Supplemental	
DEC Region # Cou	nty:Le	ead Agency:	
Project Title:			
Brief Project Description: The	he action involves		
Project Location (include str	reet address/municipality):		
Contact Person:			
Address:		State:	Zin:
	-		-
Phone:	Fax:	E-mail:	
For Conditioned Negative D	eclaration / Draft Scope / Dr	aft EIS: Public Comment Perio	od ends:/
For Public Hearing or Scopi	ng Session: Date:/	_/Time::	am/pm
Location:			
A hard copy of the Draft Sco	ope/Final Scope/DEIS/FEIS	is available at the following loc	eations:
The online version of the Draccessible web site:	raft Scope/Final Scope/DEIS	FEIS is available at the follow	ing publically
For Conditioned Negative D	eclaration: In summary, cond	ditions include:	

ENB Form January 2019



Wayne County Board of Directors June Special Board Meeting Wednesday, June 2nd, 2021 10:00am via zoom/office

https://us02web.zoom.us/j/89974994140?pwd=cWJQcG05cUtvL3NyMGlwWitKajdkQT09

# AUTHORIZATION TO DECLARE NEGATIVE DECLARATION FOR SEQR OF THE BLIND SODUS BAY WESTERN BLUFF REDI PROJECT

WHEREAS, Wayne County Soil & Water Conservation District is proposing the Blind Sodus Bay Western Bluff REDI Project, located in the Towns of Wolcott, Wayne County, New York; and

WHEREAS, the Project has been classified as a "Type I Action" as defined by the State Environmental Quality Review Act (SEQRA) in 6 NYCRR Part 617.4; and

WHEREAS, Wayne County Soil & Water Conservation District Board of Directors and its agents assumed the role of "Lead Agency" for purposes of conducting a SEQRA assessment of the Project; and

WHEREAS, Wayne County Soil & Water Conservation District Board of Directors, and its agents notified all Interested and Involved Agencies for purposes of establishing the Wayne County Soil & Water Conservation District Board of Directors as "Lead Agency" in accordance with 6 NYCRR Part 617.6(b),

WHEREAS, All Interested and Involved Agencies acknowledged and responded with appropriate comments to contribute to the review, and;

WHEREAS, Part I, II and III of a Full Environmental Assessment Form (FEAF) has been completed, project assessment completed, comments reviewed and answered with final submittal to NYSDEC Regulatory Division for final review; now, therefore be it

RESOLVED, that the Chairman of the Wayne County Soil & Water Conservation Board of Directors is hereby authorized to Declare a Negative Impact on the Blind Sodus Bay Western Bluff REDI Project Sight; and be it further

RESOLVED, that the Chairman of the Wayne County Soil & Water Conservation District and the Board of Directors, together with the representative consultants of MRB Group, are hereby authorized to take all actions, serve all policies, and complete all documents required to give full force and effect to this determination.

Chairman of Soil & Water Conservation District

Date

	Agency Use Only	[IfApplicable]
Project :		
Date :		

# Full Environmental Assessment Form Part 3 - Evaluation of the Magnitude and Importance of Project Impacts and Determination of Significance

Part 3 provides the reasons in support of the determination of significance. The lead agency must complete Part 3 for every question in Part 2 where the impact has been identified as potentially moderate to large or where there is a need to explain why a particular element of the proposed action will not, or may, result in a significant adverse environmental impact.

Based on the analysis in Part 3, the lead agency must decide whether to require an environmental impact statement to further assess the proposed action or whether available information is sufficient for the lead agency to conclude that the proposed action will not have a significant adverse environmental impact. By completing the certification on the next page, the lead agency can complete its determination of significance.

#### **Reasons Supporting This Determination:**

To complete this section:

- Identify the impact based on the Part 2 responses and describe its magnitude. Magnitude considers factors such as severity, size or extent of an impact.
- Assess the importance of the impact. Importance relates to the geographic scope, duration, probability of the impact
  occurring, number of people affected by the impact and any additional environmental consequences if the impact were to
  occur.
- The assessment should take into consideration any design element or project changes.
- Repeat this process for each Part 2 question where the impact has been identified as potentially moderate to large or where there is a need to explain why a particular element of the proposed action will not, or may, result in a significant adverse environmental impact.
- Provide the reason(s) why the impact may, or will not, result in a significant adverse environmental impact
- For Conditional Negative Declarations identify the specific condition(s) imposed that will modify the proposed action so that no significant adverse environmental impacts will result.
- Attach additional sheets, as needed.

Please see the Document attached for answers to the Part III Evaluation. Summary listed below:

Identify the impact based on the Part 2 responses and describe its magnitude. Magnitude considers factors such as severity, size or extent of an impact. ?

1. Impact on Land - Yes, but through the assessment, No-or small impact may occur

- a. The impact related to this exposed area is in regards to erosion management. The potential impact is in the amount of sediment budget material will be impacted in cu-yds in the future. Through modeling and assessment over historical photo measurements the actual contribution to the overall sediment budget for this area is minimal from the bluff face itself due to the fine composition of the soil substrate in comparison to the natural ecology of the near shore TSS and settling capabilities due to fluctuations, weather and seshe.
- b. The project construction will be relatively efficient with less than a month of construction potential, with minimal grading and shaping to achieve safe anchoring while stabilizing the bank.
- 2. Impact on Geological Features Yes, but through assessment, No or small impact may occur
- a. The area of management is a bluff face. However at the rate of erosion in the last 5 years, if left un disturbed the area would be reduced to a beach front in about 20 years, losing 10 properties and several structures completely, including two roadways, a sewer main and utilities etc. Not only would there be loss of structural materials, the bluffs would not exist.
- b. Currently, the instability of the bluff face does not provide enough security to natural flora and fauna diminishing the ability for the natural ecosystem and
- environment to habituate there. 3. Impacts on Surface Water - Yes, but through assessment, No - or small impact may occur
- a. Currently, surface water runoff is impacting other areas including the erosion on the bluff face. This project will have no negative impact based on the
- 4. Impacts on Historic and Archeological Resources Yes, but through assessment, No
- a. NYS SHPO review identified No Effect this project will have to the Historical and Archeological Resources of this area.

Determination of Significance - Type 1 and Unlisted Actions					
SEQR Status:	✓ Type I	Unlisted			
Identify portions of	EAF completed for this	Project: Part 1	Part 2	Part 3	

Upon review of the information recorded on this EAF, as noted, plus this additional support information	ion	
	1 2 6.1	- WP1
and considering both the magnitude and importance of each identified potential impact, it is the conc Wayne County Soil & Water Conservation District	lusion of the s lead agency that	ıt:
A. This project will result in no significant adverse impacts on the environment, and, therefore, statement need not be prepared. Accordingly, this negative declaration is issued.	, an environment	al impact
B. Although this project could have a significant adverse impact on the environment, that impassibstantially mitigated because of the following conditions which will be required by the lead agency		ed or
There will, therefore, be no significant adverse impacts from the project as conditioned, and, therefor declaration is issued. A conditioned negative declaration may be used only for UNLISTED actions (	re, this condition (see 6 NYCRR 6	ed negative 17.7(d)).
C. This Project may result in one or more significant adverse impacts on the environment, and statement must be prepared to further assess the impact(s) and possible mitigation and to explore alto impacts. Accordingly, this positive declaration is issued.	an environmenta ernatives to avoid	al impact I or reduce those
Name of Action: Blind Sodus Bay Barrier Bar Project: West Bar		
Name of Lead Agency: Wayne County Soil & Water Conservation District	W. A. W. W. Y.	
Name of Responsible Officer in Lead Agency: Lindsey M. Gerstenslager		
Title of Responsible Officer: District Manager		
Signature of Responsible Officer in Lead Agency:	Date:	6/18/2021
Signature of Preparer (if different from Responsible Officer) Lindsey Gerstenslager	Date:	6/18/2021
For Further Information:		
Contact Person: Lindsey M. Gerstenslager		
Address: 7312 Route 31, Lyons NY 14489		
Telephone Number: 315.946.7200		
E-mail: Lindsey@wayneNYswcd.org		
For Type 1 Actions and Conditioned Negative Declarations, a copy of this Notice is sent to:		
Chief Executive Officer of the political subdivision in which the action will be principally located (of Other involved agencies (if any) Applicant (if any) Environmental Notice Bulletin: <a href="http://www.dec.ny.gov/enb/enb.html">http://www.dec.ny.gov/enb/enb.html</a>	e.g., Town / City	/ Village of)

### **SEQRA Process information:**

- 1. The Blind Sodus Bay Western Bluff Slope Protection Project is at 90% design packet attached.
- 2. Alternatives analysis for a Gabion Retention Wall were assessed and included several factors of impact, geo-strength, management and mainly erosion management.
  - a. Initially, three alternatives were being assessed:
    - i. Do nothing which is the current situation. Just since weekly monitoring began on March 31, 2021, several unprotected areas along this 800+/- shoreline bluff face have seen topline sluffing >8 If in specific areas and 2-3 If south receding as an average along the entire bluff. 6 more 20 + year old trees have been lost since then. This option does not correlate with regulatory protection for Infrastructure as part of the CEHA program.
    - ii. Terracing Management This proposed alternative was reviewed in 2018 prior to the 220lf of emergency protection for the Sewer Force Main at the end of West Blind Sodus Bay Road with the Town of Wolcott. In order to achieve the 1 to 3 or 1 to 6 slope spec to achieve stability, it worked out to be about 900 cu yards / 100 lf of shoreline. The project is over 1020+/- feet in total and would have to be protected out into the water to not compromise the sewer main on the eastern side of the project and if grading back was to occur it would take 6 taxable properties right off the map. This alternative was looked at during the previous project but was shortly discouraged because of the in ability to assess natural establishment time with the increase variability of NYS Seasons, water level instability and storm event potential x the amount of reclamation and fill to achieve the stability. It would also due away with the natural beach at the base of the bluff face and grade out below the LWD.
    - iii. Gabion Wall (Preferred Alternative by the residents and local government for time, funding, infrastructure protected resources and the ability to commit to long term operations and maintenance on the project). There were three additional alternatives for this considered to drill the concept down for developing the 60% design and engineering management. This document is attached for review and consideration.

Identify the impact based on the Part 2 responses and describe its magnitude. Magnitude considers factors such as severity, size or extent of an impact. •

- 1. Impact on Land Yes, but through the assessment, No-or small impact may occur
  - a. The impact related to this exposed area is in regards to erosion management. The potential impact is in the amount of sediment budget material will be impacted in cuyds in the future. Through modeling and assessment over historical photo measurements the actual contribution to the overall sediment budget for this area is minimal from the bluff face itself due to the fine composition of the soil substrate in comparison to the natural ecology of the near shore TSS and settling capabilities due to fluctuations, weather and seshe.
  - b. The project construction will be relatively efficient with less than a month of construction potential, with minimal grading and shaping to achieve safe anchoring while stabilizing the bank.

The Blind Sodus Bay Western Bluff Slope Protection Project Wayne County Soil & Water Conservation District

Consultant: MRB Group

- 2. Impact on Geological Features Yes, but through assessment, No or small impact may occur
  - a. The area of management is a bluff face. However at the rate of erosion in the last 5 years, if left un disturbed the area would be reduced to a beach front in about 20 years, losing 10 properties and several structures completely, including two roadways, a sewer main and utilities etc. Not only would there be loss of structural materials, the bluffs would not exist.
  - b. Currently, the instability of the bluff face does not provide enough security to natural flora and fauna diminishing the ability for the natural ecosystem and environment to habituate there.
- 3. Impacts on Surface Water Yes, but through assessment, No or small impact may occur
  - a. Currently, surface water runoff is impacting other areas including the erosion on the bluff face. This project will have no negative impact based on the 90% design.
- 4. Impacts on Historic and Archeological Resources Yes, but through assessment, No
  - a. NYS SHPO review identified No Effect this project will have to the Historical and Archeological Resources of this area.

The assessment should take into consideration any design element or project changes. •

Overall assessment included review of various design elements and changes were made based on continued assessment review through the SEQR process due to soils, construction and increased cost of materials due to COVID. Through the Joint Application Permitting process, the design team is prepared to make design adjustments and justifications to address CEHA, DOS and WQ regulation processes affiliated with Federal and State Regulatory partners. At this time, the design of the project meets all local standards for construction and will fall into the Town's Codes appropriately without variance.

Provide the reason(s) why the impact may, or will not, result in a significant adverse environmental impact •

The Blind Sodus Bay Western Bluff Slope Protection Project addresses protection to 11 seasonal residences, 1 permanent residence, a sewer main, utilities for electric and phone service, two private roadways and the tie in for the success of a started project in 2019 completed by the Town of Wolcott to save the end of a roadway that provides public safety. This overall project will mitigate loss of tax revenue, increase public safety, stabilize tree stands at the top of the existing slope and manage erosion over the next 30 years. Because of the overall degradation of this area due to natural processes, the loss of materials is significant and will provide a more stable environment for nesting and/or additional plantings. The residents of these properties are interested in additional plantings and landscaping for natural habitats in partnership with this project. They are all science minded citizens.

After review of all the information in the attached packet, the District's Board of Directors declared a Negative Declaration for Type 1 action on this project with no-to minimal impacts. Additional review and adjustments will be made based on the 90% drawings attached as part of the Joint application review.

# Full Environmental Assessment Form Part 2 - Identification of Potential Project Impacts

Project : Date :

**Part 2** is to be completed by the lead agency. Part 2 is designed to help the lead agency inventory all potential resources that could be affected by a proposed project or action. We recognize that the lead agency's reviewer(s) will not necessarily be environmental professionals. So, the questions are designed to walk a reviewer through the assessment process by providing a series of questions that can be answered using the information found in Part 1. To further assist the lead agency in completing Part 2, the form identifies the most relevant questions in Part 1 that will provide the information needed to answer the Part 2 question. When Part 2 is completed, the lead agency will have identified the relevant environmental areas that may be impacted by the proposed activity.

If the lead agency is a state agency **and** the action is in any Coastal Area, complete the Coastal Assessment Form before proceeding with this assessment.

### **Tips for completing Part 2:**

- Review all of the information provided in Part 1.
- Review any application, maps, supporting materials and the Full EAF Workbook.
- Answer each of the 18 questions in Part 2.
- If you answer "Yes" to a numbered question, please complete all the questions that follow in that section.
- If you answer "No" to a numbered question, move on to the next numbered question.
- Check appropriate column to indicate the anticipated size of the impact.
- Proposed projects that would exceed a numeric threshold contained in a question should result in the reviewing agency checking the box "Moderate to large impact may occur."
- The reviewer is not expected to be an expert in environmental analysis.
- If you are not sure or undecided about the size of an impact, it may help to review the sub-questions for the general question and consult the workbook.
- When answering a question consider all components of the proposed activity, that is, the "whole action".
- Consider the possibility for long-term and cumulative impacts as well as direct impacts.
- Answer the question in a reasonable manner considering the scale and context of the project.

Proposed action may involve construction on, or physical alteration of, the land surface of the proposed site. (See Part 1. D.1)  If "Yes", answer questions a - j. If "No", move on to Section 2.	□ NO □ YES		YES
	Relevant Part I Question(s)	No, or small impact may occur	Moderate to large impact may occur
a. The proposed action may involve construction on land where depth to water table is less than 3 feet.	E2d		
b. The proposed action may involve construction on slopes of 15% or greater.	E2f		
c. The proposed action may involve construction on land where bedrock is exposed, or generally within 5 feet of existing ground surface.	E2a		
d. The proposed action may involve the excavation and removal of more than 1,000 tons of natural material.	D2a		
e. The proposed action may involve construction that continues for more than one year or in multiple phases.	D1e		
f. The proposed action may result in increased erosion, whether from physical disturbance or vegetation removal (including from treatment by herbicides).	D2e, D2q		
g. The proposed action is, or may be, located within a Coastal Erosion hazard area.	Bli		
h. Other impacts:			

2. Impact on Geological Features			
The proposed action may result in the modification or destruction of, or inhib access to, any unique or unusual land forms on the site (e.g., cliffs, dunes, minerals, fossils, caves). (See Part 1. E.2.g)	ıt □ NO		YES
If "Yes", answer questions a - c. If "No", move on to Section 3.	Relevant Part I Question(s)	No, or small impact may occur	Moderate to large impact may occur
a. Identify the specific land form(s) attached:	E2g		
b. The proposed action may affect or is adjacent to a geological feature listed as a registered National Natural Landmark.  Specific feature:	E3c		
c. Other impacts:			
3. Impacts on Surface Water  The proposed action may affect one or more wetlands or other surface water bodies (e.g., streams, rivers, ponds or lakes). (See Part 1. D.2, E.2.h)  If "Yes", answer questions a - l. If "No", move on to Section 4.	□ NO		YES
	Relevant Part I Question(s)	No, or small impact may occur	Moderate to large impact may occur
a. The proposed action may create a new water body.	D2b, D1h		
b. The proposed action may result in an increase or decrease of over 10% or more than a 10 acre increase or decrease in the surface area of any body of water.	D2b		
c. The proposed action may involve dredging more than 100 cubic yards of material from a wetland or water body.	D2a		
d. The proposed action may involve construction within or adjoining a freshwater or tidal wetland, or in the bed or banks of any other water body.	E2h		
e. The proposed action may create turbidity in a waterbody, either from upland erosion, runoff or by disturbing bottom sediments.	D2a, D2h		
f. The proposed action may include construction of one or more intake(s) for withdrawal of water from surface water.	D2c		
g. The proposed action may include construction of one or more outfall(s) for discharge of wastewater to surface water(s).	D2d		
h. The proposed action may cause soil erosion, or otherwise create a source of stormwater discharge that may lead to siltation or other degradation of receiving water bodies.	D2e		
i. The proposed action may affect the water quality of any water bodies within or downstream of the site of the proposed action.	E2h		
j. The proposed action may involve the application of pesticides or herbicides in or around any water body.	D2q, E2h		
k. The proposed action may require the construction of new, or expansion of existing,	D1a, D2d		

wastewater treatment facilities.

1. Other impacts:			
<b>4. Impact on groundwater</b> The proposed action may result in new or additional use of ground water, or may have the potential to introduce contaminants to ground water or an aquife (See Part 1. D.2.a, D.2.c, D.2.d, D.2.p, D.2.q, D.2.t)  If "Yes", answer questions a - h. If "No", move on to Section 5.	□ NC	) [	YES
ij Tes , unswer questions a n. ij 110 , move on to section 3.	Relevant Part I Question(s)	No, or small impact may occur	Moderate to large impact may occur
a. The proposed action may require new water supply wells, or create additional demand on supplies from existing water supply wells.	D2c		
b. Water supply demand from the proposed action may exceed safe and sustainable withdrawal capacity rate of the local supply or aquifer.  Cite Source:	D2c		
c. The proposed action may allow or result in residential uses in areas without water and sewer services.	D1a, D2c		
d. The proposed action may include or require wastewater discharged to groundwater.	D2d, E2l		
e. The proposed action may result in the construction of water supply wells in locations where groundwater is, or is suspected to be, contaminated.	D2c, E1f, E1g, E1h		
f. The proposed action may require the bulk storage of petroleum or chemical products over ground water or an aquifer.	D2p, E2l		
g. The proposed action may involve the commercial application of pesticides within 100 feet of potable drinking water or irrigation sources.	E2h, D2q, E2l, D2c		
h. Other impacts:			
5. Impact on Flooding  The proposed action may result in development on lands subject to flooding.  (See Part 1. E.2)  If "Yes", answer questions a - g. If "No", move on to Section 6.	□NC	) [	YES
	Relevant Part I Question(s)	No, or small impact may occur	Moderate to large impact may occur
a. The proposed action may result in development in a designated floodway.	E2i		
b. The proposed action may result in development within a 100 year floodplain.	E2j		
c. The proposed action may result in development within a 500 year floodplain.	E2k		
d. The proposed action may result in, or require, modification of existing drainage patterns.	D2b, D2e		
e. The proposed action may change flood water flows that contribute to flooding.	D2b, E2i, E2j, E2k		
f. If there is a dam located on the site of the proposed action, is the dam in need of repair, or upgrade?	Ele		

g. Other impacts:			
6. Impacts on Air  The proposed action may include a state regulated air emission source.  (See Part 1. D.2.f., D.2.h, D.2.g)  If "Yes", answer questions a - f. If "No", move on to Section 7.	□ NO		YES
	Relevant Part I Question(s)	No, or small impact may occur	Moderate to large impact may occur
<ul> <li>a. If the proposed action requires federal or state air emission permits, the action may also emit one or more greenhouse gases at or above the following levels: <ol> <li>i. More than 1000 tons/year of carbon dioxide (CO<sub>2</sub>)</li> <li>ii. More than 3.5 tons/year of nitrous oxide (N<sub>2</sub>O)</li> <li>iii. More than 1000 tons/year of carbon equivalent of perfluorocarbons (PFCs)</li> <li>iv. More than .045 tons/year of sulfur hexafluoride (SF<sub>6</sub>)</li> <li>v. More than 1000 tons/year of carbon dioxide equivalent of hydrochloroflourocarbons (HFCs) emissions</li> <li>vi. 43 tons/year or more of methane</li> </ol> </li> </ul>	D2g D2g D2g D2g D2g D2g		
b. The proposed action may generate 10 tons/year or more of any one designated hazardous air pollutant, or 25 tons/year or more of any combination of such hazardous air pollutants.	D2g		
c. The proposed action may require a state air registration, or may produce an emissions rate of total contaminants that may exceed 5 lbs. per hour, or may include a heat source capable of producing more than 10 million BTU's per hour.	D2f, D2g		
d. The proposed action may reach 50% of any of the thresholds in "a" through "c", above.	D2g		
e. The proposed action may result in the combustion or thermal treatment of more than 1 ton of refuse per hour.	D2s		
f. Other impacts:			
7. Impact on Plants and Animals  The proposed action may result in a loss of flora or fauna. (See Part 1. E.2. If "Yes", answer questions a - j. If "No", move on to Section 8.	mq.)	□NO	□ YES
	Relevant Part I Question(s)	No, or small impact may occur	Moderate to large impact may occur
a. The proposed action may cause reduction in population or loss of individuals of any threatened or endangered species, as listed by New York State or the Federal government, that use the site, or are found on, over, or near the site.	E2o		
b. The proposed action may result in a reduction or degradation of any habitat used by any rare, threatened or endangered species, as listed by New York State or the federal government.	E2o		
c. The proposed action may cause reduction in population, or loss of individuals, of any species of special concern or conservation need, as listed by New York State or the Federal government, that use the site, or are found on, over, or near the site.	E2p		
d. The proposed action may result in a reduction or degradation of any habitat used by any species of special concern and conservation need, as listed by New York State or the Federal government.	E2p		

e. The proposed action may diminish the capacity of a registered National Natural Landmark to support the biological community it was established to protect.	E3c		
f. The proposed action may result in the removal of, or ground disturbance in, any portion of a designated significant natural community.  Source:	E2n		
g. The proposed action may substantially interfere with nesting/breeding, foraging, or over-wintering habitat for the predominant species that occupy or use the project site.	E2m		
h. The proposed action requires the conversion of more than 10 acres of forest, grassland or any other regionally or locally important habitat.  Habitat type & information source:	E1b		
i. Proposed action (commercial, industrial or recreational projects, only) involves use of herbicides or pesticides.	D2q		
j. Other impacts:			
8. Impact on Agricultural Resources The proposed action may impact agricultural resources. (See Part 1. E.3.a. ar	nd b.)	□ NO	□ YES
If "Yes", answer questions a - h. If "No", move on to Section 9.			
If "Yes", answer questions a - h. If "No", move on to Section 9.	Relevant Part I Question(s)	No, or small impact may occur	Moderate to large impact may occur
a. The proposed action may impact soil classified within soil group 1 through 4 of the NYS Land Classification System.	Part I	small impact	to large impact may
a. The proposed action may impact soil classified within soil group 1 through 4 of the	Part I Question(s)	small impact may occur	to large impact may occur
<ul> <li>a. The proposed action may impact soil classified within soil group 1 through 4 of the NYS Land Classification System.</li> <li>b. The proposed action may sever, cross or otherwise limit access to agricultural land</li> </ul>	Part I Question(s) E2c, E3b	small impact may occur	to large impact may occur
<ul> <li>a. The proposed action may impact soil classified within soil group 1 through 4 of the NYS Land Classification System.</li> <li>b. The proposed action may sever, cross or otherwise limit access to agricultural land (includes cropland, hayfields, pasture, vineyard, orchard, etc).</li> <li>c. The proposed action may result in the excavation or compaction of the soil profile of</li> </ul>	Part I Question(s) E2c, E3b E1a, Elb	small impact may occur	to large impact may occur
<ul> <li>a. The proposed action may impact soil classified within soil group 1 through 4 of the NYS Land Classification System.</li> <li>b. The proposed action may sever, cross or otherwise limit access to agricultural land (includes cropland, hayfields, pasture, vineyard, orchard, etc).</li> <li>c. The proposed action may result in the excavation or compaction of the soil profile of active agricultural land.</li> <li>d. The proposed action may irreversibly convert agricultural land to non-agricultural uses, either more than 2.5 acres if located in an Agricultural District, or more than 10</li> </ul>	Part I Question(s) E2c, E3b E1a, Elb	small impact may occur	to large impact may occur
<ul> <li>a. The proposed action may impact soil classified within soil group 1 through 4 of the NYS Land Classification System.</li> <li>b. The proposed action may sever, cross or otherwise limit access to agricultural land (includes cropland, hayfields, pasture, vineyard, orchard, etc).</li> <li>c. The proposed action may result in the excavation or compaction of the soil profile of active agricultural land.</li> <li>d. The proposed action may irreversibly convert agricultural land to non-agricultural uses, either more than 2.5 acres if located in an Agricultural District, or more than 10 acres if not within an Agricultural District.</li> <li>e. The proposed action may disrupt or prevent installation of an agricultural land</li> </ul>	Part I Question(s)  E2c, E3b  E1a, Elb  E3b  E1b, E3a	small impact may occur	to large impact may occur
<ul> <li>a. The proposed action may impact soil classified within soil group 1 through 4 of the NYS Land Classification System.</li> <li>b. The proposed action may sever, cross or otherwise limit access to agricultural land (includes cropland, hayfields, pasture, vineyard, orchard, etc).</li> <li>c. The proposed action may result in the excavation or compaction of the soil profile of active agricultural land.</li> <li>d. The proposed action may irreversibly convert agricultural land to non-agricultural uses, either more than 2.5 acres if located in an Agricultural District, or more than 10 acres if not within an Agricultural District.</li> <li>e. The proposed action may disrupt or prevent installation of an agricultural land management system.</li> <li>f. The proposed action may result, directly or indirectly, in increased development</li> </ul>	Part I Question(s)  E2c, E3b  E1a, Elb  E3b  E1b, E3a  El a, E1b  C2c, C3,	small impact may occur	to large impact may occur

9. Impact on Aesthetic Resources  The land use of the proposed action are obviously different from, or are in sharp contrast to, current land use patterns between the proposed project and a scenic or aesthetic resource. (Part 1. E.1.a, E.1.b, E.3.h.)  If "Yes", answer questions a - g. If "No", go to Section 10.		) 🗆	YES
	Relevant Part I Question(s)	No, or small impact may occur	Moderate to large impact may occur
a. Proposed action may be visible from any officially designated federal, state, or local scenic or aesthetic resource.	E3h		
b. The proposed action may result in the obstruction, elimination or significant screening of one or more officially designated scenic views.	E3h, C2b		
c. The proposed action may be visible from publicly accessible vantage points: i. Seasonally (e.g., screened by summer foliage, but visible during other seasons) ii. Year round	E3h		
<ul><li>d. The situation or activity in which viewers are engaged while viewing the proposed action is:</li><li>i. Routine travel by residents, including travel to and from work</li><li>ii. Recreational or tourism based activities</li></ul>	E3h E2q, E1c	_ _	_ _
e. The proposed action may cause a diminishment of the public enjoyment and appreciation of the designated aesthetic resource.	E3h		
f. There are similar projects visible within the following distance of the proposed project:  0-1/2 mile  ½ -3 mile  3-5 mile  5+ mile	D1a, E1a, D1f, D1g		
g. Other impacts:			
10. Impact on Historic and Archeological Resources  The proposed action may occur in or adjacent to a historic or archaeological resource. (Part 1. E.3.e, f. and g.)  If "Yes", answer questions a - e. If "No", go to Section 11.		) 🗆	YES
	Relevant Part I Question(s)	No, or small impact may occur	Moderate to large impact may occur
a. The proposed action may occur wholly or partially within, or substantially contiguous to, any buildings, archaeological site or district which is listed on the National or State Register of Historical Places, or that has been determined by the Commissioner of the NYS Office of Parks, Recreation and Historic Preservation to be eligible for listing on the State Register of Historic Places.	E3e		
b. The proposed action may occur wholly or partially within, or substantially contiguous to, an area designated as sensitive for archaeological sites on the NY State Historic Preservation Office (SHPO) archaeological site inventory.	E3f		
c. The proposed action may occur wholly or partially within, or substantially contiguous to, an archaeological site not included on the NY SHPO inventory.  Source:	E3g		

d. Other impacts:			
If any of the above (a-d) are answered "Moderate to large impact may e. occur", continue with the following questions to help support conclusions in Part 3:			
<ol> <li>The proposed action may result in the destruction or alteration of all or part of the site or property.</li> </ol>	E3e, E3g, E3f		
<ul><li>ii. The proposed action may result in the alteration of the property's setting or integrity.</li></ul>	E3e, E3f, E3g, E1a, E1b		
iii. The proposed action may result in the introduction of visual elements which are out of character with the site or property, or may alter its setting.	E3e, E3f, E3g, E3h, C2, C3		
11. Impact on Open Space and Recreation  The proposed action may result in a loss of recreational opportunities or a reduction of an open space resource as designated in any adopted municipal open space plan.  (See Part 1. C.2.c, E.1.c., E.2.q.)  If "Yes", answer questions a - e. If "No", go to Section 12.	□NO	) 🗆	YES
•	Relevant	No, or	Moderate
	Part I Question(s)	small impact may occur	to large impact may occur
a. The proposed action may result in an impairment of natural functions, or "ecosystem services", provided by an undeveloped area, including but not limited to stormwater storage, nutrient cycling, wildlife habitat.	D2e, E1b E2h, E2m, E2o, E2n, E2p		
b. The proposed action may result in the loss of a current or future recreational resource.	C2a, E1c, C2c, E2q		
c. The proposed action may eliminate open space or recreational resource in an area with few such resources.	C2a, C2c E1c, E2q		
d. The proposed action may result in loss of an area now used informally by the community as an open space resource.	C2c, E1c		
e. Other impacts:			
12. Impact on Critical Environmental Areas  The proposed action may be located within or adjacent to a critical environmental area (CEA). (See Part 1. E.3.d)  If "Yes", answer questions a - c. If "No", go to Section 13.		) <u> </u>	YES
	Relevant	No, or	Moderate
	Part I Question(s)	small impact may occur	to large impact may occur
a. The proposed action may result in a reduction in the quantity of the resource or characteristic which was the basis for designation of the CEA.	E3d		
b. The proposed action may result in a reduction in the quality of the resource or characteristic which was the basis for designation of the CEA.	E3d		
c. Other impacts:			

13. Impact on Transportation  The proposed action may result in a change to existing transportation systems (See Part 1. D.2.j)	s. 🗆 No	O 🗖	YES
If "Yes", answer questions a - f. If "No", go to Section 14.	Relevant Part I Question(s)	No, or small impact may occur	Moderate to large impact may occur
a. Projected traffic increase may exceed capacity of existing road network.	D2j		
b. The proposed action may result in the construction of paved parking area for 500 or more vehicles.	D2j		
c. The proposed action will degrade existing transit access.	D2j		
d. The proposed action will degrade existing pedestrian or bicycle accommodations.	D2j		
e. The proposed action may alter the present pattern of movement of people or goods.	D2j		
f. Other impacts:			
	1		•
14. Impact on Energy  The proposed action may cause an increase in the use of any form of energy.  (See Part 1. D.2.k)  If "Yes", answer questions a - e. If "No", go to Section 15.	□Nº	O 🗆	YES
	Relevant Part I Question(s)	No, or small impact may occur	Moderate to large impact may occur
a. The proposed action will require a new, or an upgrade to an existing, substation.	D2k		
b. The proposed action will require the creation or extension of an energy transmission or supply system to serve more than 50 single or two-family residences or to serve a commercial or industrial use.	D1f, D1q, D2k		
c. The proposed action may utilize more than 2,500 MWhrs per year of electricity.	D2k		
d. The proposed action may involve heating and/or cooling of more than 100,000 square feet of building area when completed.	D1g		
e. Other Impacts:			
[12]			
15. Impact on Noise, Odor, and Light  The proposed action may result in an increase in noise, odors, or outdoor ligh  (See Part 1. D.2.m., n., and o.)  If "Yes", answer questions a - f. If "No", go to Section 16.	ting.   NC	) 🗆	YES
J ,	Relevant Part I Question(s)	No, or small impact may occur	Moderate to large impact may occur
a. The proposed action may produce sound above noise levels established by local regulation.	D2m		
b. The proposed action may result in blasting within 1,500 feet of any residence, hospital, school, licensed day care center, or nursing home.	D2m, E1d		

c. The proposed action may result in routine odors for more than one hour per day.

D2o

d. The proposed action may result in light shining onto adjoining properties.	D2n	
e. The proposed action may result in lighting creating sky-glow brighter than existing area conditions.	D2n, E1a	
f. Other impacts:		

#### 16. Impact on Human Health The proposed action may have an impact on human health from exposure $\square$ NO $\square$ YES to new or existing sources of contaminants. (See Part 1.D.2.q., E.1. d. f. g. and h.) If "Yes", answer questions a - m. If "No", go to Section 17. Relevant Moderate No,or Part I small to large **Ouestion(s)** impact impact may may cccur occur a. The proposed action is located within 1500 feet of a school, hospital, licensed day E1d П П care center, group home, nursing home or retirement community. Elg, Elh b. The site of the proposed action is currently undergoing remediation. Elg, Elh П c. There is a completed emergency spill remediation, or a completed environmental site remediation on, or adjacent to, the site of the proposed action. Elg, Elh d. The site of the action is subject to an institutional control limiting the use of the П property (e.g., easement or deed restriction). e. The proposed action may affect institutional control measures that were put in place Elg, Elh П to ensure that the site remains protective of the environment and human health. D2t f. The proposed action has adequate control measures in place to ensure that future generation, treatment and/or disposal of hazardous wastes will be protective of the environment and human health. g. The proposed action involves construction or modification of a solid waste D2q, E1f П management facility. D2q, E1f h. The proposed action may result in the unearthing of solid or hazardous waste. П D2r, D2s i. The proposed action may result in an increase in the rate of disposal, or processing, of solid waste. j. The proposed action may result in excavation or other disturbance within 2000 feet of E1f, E1g a site used for the disposal of solid or hazardous waste. E1h E1f, E1g k. The proposed action may result in the migration of explosive gases from a landfill П П site to adjacent off site structures. D2s, E1f, 1. The proposed action may result in the release of contaminated leachate from the D2r project site. m. Other impacts:

17. Consistency with Community Plans  The proposed action is not consistent with adopted land use plans.  (See Part 1. C.1, C.2. and C.3.)  If "Yes", answer questions a - h. If "No", go to Section 18.	□NO		YES .
ij Tes , answer questions a n. ij Tio , go to section 10.	Relevant Part I Question(s)	No, or small impact may occur	Moderate to large impact may occur
a. The proposed action's land use components may be different from, or in sharp contrast to, current surrounding land use pattern(s).	C2, C3, D1a E1a, E1b		
b. The proposed action will cause the permanent population of the city, town or village in which the project is located to grow by more than 5%.	C2		
c. The proposed action is inconsistent with local land use plans or zoning regulations.	C2, C2, C3		
d. The proposed action is inconsistent with any County plans, or other regional land use plans.	C2, C2		
e. The proposed action may cause a change in the density of development that is not supported by existing infrastructure or is distant from existing infrastructure.	C3, D1c, D1d, D1f, D1d, Elb		
f. The proposed action is located in an area characterized by low density development that will require new or expanded public infrastructure.	C4, D2c, D2d D2j		
g. The proposed action may induce secondary development impacts (e.g., residential or commercial development not included in the proposed action)	C2a		
h. Other:			
<u> </u>			
19. Consistency with Community Character			
18. Consistency with Community Character  The proposed project is inconsistent with the existing community character.  (See Part 1. C.2, C.3, D.2, E.3)	□ NO	)	/ES
The proposed project is inconsistent with the existing community character. (See Part 1. C.2, C.3, D.2, E.3)	Relevant Part I Question(s)	No, or small impact may occur	Moderate to large impact may occur
The proposed project is inconsistent with the existing community character. (See Part 1. C.2, C.3, D.2, E.3)	Relevant Part I Question(s)	No, or small impact	Moderate to large impact may
The proposed project is inconsistent with the existing community character. (See Part 1. C.2, C.3, D.2, E.3)  If "Yes", answer questions a - g. If "No", proceed to Part 3.  a. The proposed action may replace or eliminate existing facilities, structures, or areas	Relevant Part I Question(s)	No, or small impact may occur	Moderate to large impact may occur
The proposed project is inconsistent with the existing community character. (See Part 1. C.2, C.3, D.2, E.3)  If "Yes", answer questions a - g. If "No", proceed to Part 3.  a. The proposed action may replace or eliminate existing facilities, structures, or areas of historic importance to the community.  b. The proposed action may create a demand for additional community services (e.g.	Relevant Part I Question(s)	No, or small impact may occur	Moderate to large impact may occur
The proposed project is inconsistent with the existing community character. (See Part 1. C.2, C.3, D.2, E.3)  If "Yes", answer questions a - g. If "No", proceed to Part 3.  a. The proposed action may replace or eliminate existing facilities, structures, or areas of historic importance to the community.  b. The proposed action may create a demand for additional community services (e.g. schools, police and fire)  c. The proposed action may displace affordable or low-income housing in an area where	Relevant Part I Question(s)  E3e, E3f, E3g  C4  C2, C3, D1f	No, or small impact may occur	Moderate to large impact may occur
The proposed project is inconsistent with the existing community character. (See Part 1. C.2, C.3, D.2, E.3)  If "Yes", answer questions a - g. If "No", proceed to Part 3.  a. The proposed action may replace or eliminate existing facilities, structures, or areas of historic importance to the community.  b. The proposed action may create a demand for additional community services (e.g. schools, police and fire)  c. The proposed action may displace affordable or low-income housing in an area where there is a shortage of such housing.  d. The proposed action may interfere with the use or enjoyment of officially recognized	Relevant Part I Question(s)  E3e, E3f, E3g  C4  C2, C3, D1f D1g, E1a	No, or small impact may occur	Moderate to large impact may occur
The proposed project is inconsistent with the existing community character. (See Part 1. C.2, C.3, D.2, E.3)  If "Yes", answer questions a - g. If "No", proceed to Part 3.  a. The proposed action may replace or eliminate existing facilities, structures, or areas of historic importance to the community.  b. The proposed action may create a demand for additional community services (e.g. schools, police and fire)  c. The proposed action may displace affordable or low-income housing in an area where there is a shortage of such housing.  d. The proposed action may interfere with the use or enjoyment of officially recognized or designated public resources.  e. The proposed action is inconsistent with the predominant architectural scale and	Relevant Part I Question(s)  E3e, E3f, E3g  C4  C2, C3, D1f D1g, E1a  C2, E3	No, or small impact may occur	Moderate to large impact may occur

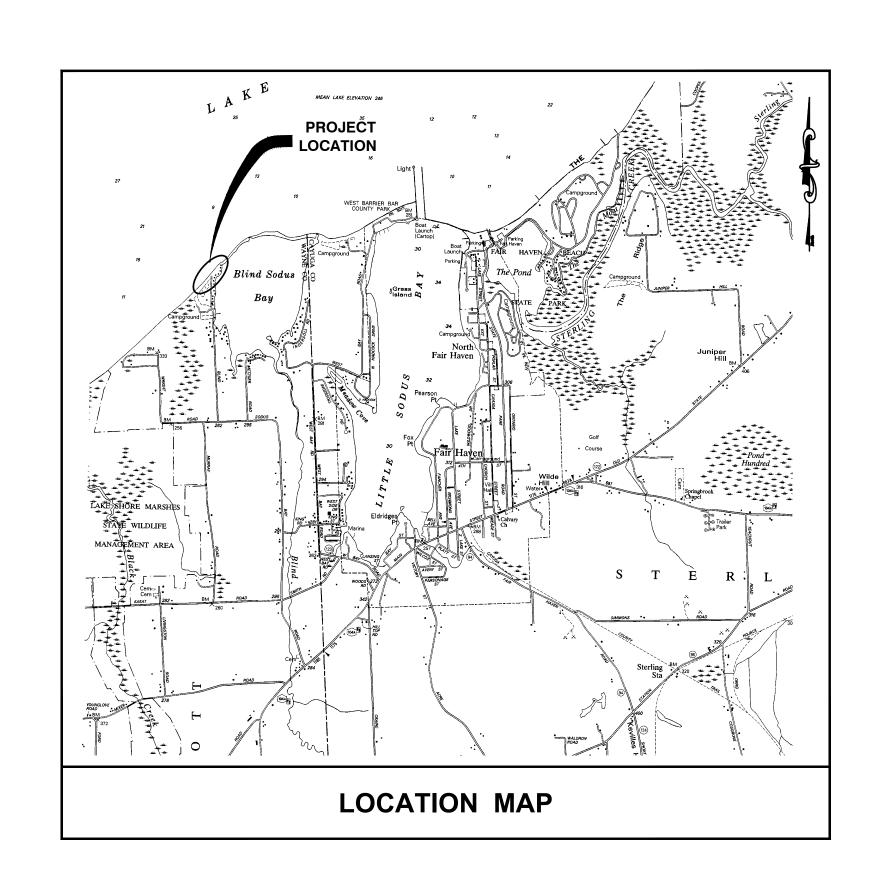
# CONTRACT DRAWINGS FOR THE

# LAKE ONTARIO SHORE LINE REPAIR PROJECT BLIND SODUS BAY WESTERN BLUFF

LAKE ONTARIO - RESILIENCY & ECONOMIC DEVELOPMENT INITIATIVE (REDI)

GRANT NO.





# WAYNE COUNTY SOIL & WATER CONSERVATION DISTRICT WAYNE COUNTY NEW YORK

# **DRAWING INDEX:**

# SHEET NO. DRAWING TITLE

COVER

N-1 GENERAL PLAN AND NOTES

WZTC-1 WORK ZONE TRAFFIC CONTROL AND CONSTRUCTION STAGING

G-1 PROPOSED SITE PLAN AND ELEVATION

G-2 PROPOSED SITE PLAN AND ELEVATION

G-3 PROPOSED SITE PLAN AND ELEVATION

D-1 DRAINAGE PLAN

RW-1 SOIL NAIL WALL PROFILE

RW-2 MSE GABION WALL PROFILE

RW-3 MSE GABION WALL PROFILE

RW-4 MSE GABION WALL PROFILE

RW-5 MSE GABION WALL PROFILE

RW-6 RETAINING WALL CROSS-SECTIONS

RW-7 SOIL NAIL WALL CONSTRUCTION DETAILS

RW-9 MSE GABION WALL CONSTRUCTION DETAILS

RW-10 MSE GABION WALL CONSTRUCTION DETAILS

RW-10 MSE GABION WALL CONSTRUCTION DETAILS

S-1 CROSS SECTIONS

S-2 CROSS SECTIONS

S-3 CROSS SECTIONS

S-4 CROSS SECTIONS

S-5 CROSS SECTIONS

S-6 CROSS SECTIONS

S-7 CROSS SECTIONS

**MAY 2021** 



Engineering, Architecture & Surveying, D.P.C.

The Culver Road Armory, 145 Culver Road, Suite 160, Rochester, New York 14620 Phone: 585-381-9250

www.mrbgroup.com

PROJECT # 2317.20001.000

Copyright © 2021 MRB group All Rights Reserved

### **GENERAL NOTES:**

- 1. SURVEY AND BASE MAPPING INFORMATION, DATED SEPTEMBER 2020, PROVIDED BY: KOCHER SURVEYING, P.C.
  - 116 WEST MILLER STREET, NEWARK, NY 14513
  - PHONE: 315.331.2800 FAX: 315.331.2445
  - WEBSITE: WWW.KOCHERSURVEYING.COM

REFERENCE DATUM IS NEW YORK STATE PLANE COORDINATE, CENTRAL ZONE, NORTH AMERICAN VERTICAL DATUM 1988 (IGLD 1985)

- 2. CONTRACTOR SHALL BE RESPONSIBLE FOR VERIFYING ALL DIMENSIONS, GRADES, QUANTITIES AND FIELD CONDITIONS PRIOR TO BIDDING THE WORK OR ORDERING MATERIALS.
- 3. WORK WILL BE PERFORMED IN ACCORDANCE WITH FEDERAL AND STATE ISSUED PERMITS
- 4. CONSTRUCTION BEST MANAGEMENT PRACTICES (BMP'S): UNLESS SPECIFICALLY APPROVED OTHERWISE THROUGH ISSUANCE OF A VARIANCE BY THE ARMY CORPS OF ENGINEERS DISTRICT ENGINEER, THE FOLLOWING BMP'S MUST BE IMPLEMENTED TO THE MAXIMUM DEGREE PRACTICABLE, TO MINIMIZE EROSION, MIGRATION OF SEDIMENTS, AND ADVERSE ENVIRONMENTAL IMPACTS. NOTE THAT AT A MINIMUM, ALL EROSION AND SEDIMENT CONTROL AND STORM WATER MANAGEMENT PRACTICES MUST BE DESIGNED, INSTALLED AND MAINTAINED THROUGHOUT THE ENTIRE CONSTRUCTION PROJECT IN ACCORDANCE WITH THE LATEST VERSION OF THE "NEW YORK STANDARDS AND SPECIFICATIONS FOR EROSION AND SEDIMENT CONTROL" AND THE "NEW YORK STATE STORM WATER MANAGEMENT DESIGN MANUAL". THESE DOCUMENTS ARE AVAILABLE AT: HTTP://www.dec.ny.gov/chemical/29066.html and http://www.dec.ny.gov/chemical/29072.html, respectively. Prior to the discharge of any dredged or fill material into waters of the United STATES, INCLUDING WETLANDS, AUTHORIZED BY NWP, THE PERMITTEE MUST INSTALL AND MAINTAIN EROSION AND SEDIMENTATION CONTROLS IN AND/OR ADJACENT TO WETLANDS OR OTHER WATERS OF THE UNITED STATES.
  - a). ALL SYNTHETIC EROSION CONTROL FEATURES (E.G., SILT FENCING, NETTING, MATS), WHICH ARE INTENDED FOR TEMPORARY USE DURING CONSTRUCTION, SHALL BE COMPLETELY REMOVED AND PROPERLY DISPOSED OF AFTER THEIR INITIAL PURPOSE HAS BEEN SERVED. ONLY NATURAL FIBER MATERIALS, WHICH WILL DEGRADE OVER TIME, MAY BE ABANDONED IN PLACE.
  - b). MATERIALS RESULTING FROM TRENCH EXCAVATION FOR UTILITY LINE INSTALLATION OR DITCH RESHAPING ACTIVITIES WHICH ARE TEMPORARILY SIDECAST OR STOCKPILED INTO WATERS OF THE UNITED STATES MUST BE BACKFILLED OR REMOVED TO AN UPLAND AREA WITHIN 30 DAYS OF THE DATE OF DEPOSITION. NOTE: UPLAND OPTIONS SHALL BE UTILIZED PRIOR TO TEMPORARY PLACEMENT WITHIN WATERS OF THE U.S., UNLESS IT CAN BE DEMONSTRATED THAT IT WOULD NOT BE PRACTICABLE OR IF THE IMPACTS OF COMPLYING WITH THIS UPLAND OPTION REQUIREMENT WOULD RESULT IN MORE ADVERSE IMPACTS TO THE AQUATIC ENVIRONMENT.
  - c). FOR TRENCHING ACTIVITIES IN WETLANDS THE APPLICANT SHALL INSTALL IMPERMEABLE TRENCH DAMS OR TRENCH BREAKERS AT THE WETLAND BOUNDARIES AND EVERY 100 FEET WITHIN WETLAND AREAS TO PREVENT INADVERTENT DRAINAGE OF WETLANDS OR OTHER WATERS OF THE UNITED STATES.
  - i). DRY STREAM CROSSING METHODS (E.G., DIVERSION, DAM AND PUMP, FLUME, BORE) SHALL BE UTILIZED FOR CULVERT OR OTHER PIPE, OR UTILITY INSTALLATIONS TO REDUCE DOWNSTREAM IMPACTS FROM TURBIDITY AND SEDIMENTATION. THIS MAY REQUIRE PIPING OR PUMPING THE STREAM FLOW AROUND THE WORK AREA AND THE USE OF COFFERDAMS.
  - e). NO IN-STREAM WORK SHALL OCCUR DURING PERIODS OF HIGH FLOW, EXCEPT FOR WORK THAT OCCURS IN DEWATERED AREAS BEHIND TEMPORARY DIVERSIONS, COFFERDAMS OR CAUSEWAYS.
  - CONSTRUCTION ACCESS AND STAGING AREAS SHALL BE BY MEANS THAT AVOID OR MINIMIZE IMPACTS TO AQUATIC SITES (E.G. USE OF UPLAND AREAS FOR ACCESS & STAGING, FLOATING BARGES, MATS, ETC.). DISCHARGES OF FILL MATERIAL ASSOCIATED WITH THE CONSTRUCTION OF TEMPORARY ACCESS ROADS, STAGING AREAS AND WORK PADS IN WETLANDS SHALL BE PLACED ON FILTER FABRIC. ALL TEMPORARY FILLS SHALL BE REMOVED UPON COMPLETION OF THE WORK AND THE DISTURBED AREA RESTORED TO PRE—CONSTRUCTION CONTOURS, ELEVATIONS AND WETLAND CONDITIONS, INCLUDING COVER TYPE. ALL VEGETATION UTILIZED IN THE RESTORATION ACTIVITY SHALL CONSIST OF NATIVE SPECIES.
  - g). ALL RETURN FLOW FROM DREDGED MATERIAL DISPOSAL AREAS SHALL NOT RESULT IN AN INCREASE IN TURBIDITY IN THE RECEIVING WATER BODY THAT WILL CAUSE A SUBSTANTIAL VISIBLE CONTRAST TO NATURAL CONDITIONS. (SEE NWP #16)
  - h). FOR ACTIVITIES INVOLVING THE PLACEMENT OF CONCRETE INTO WATERS OF THE U.S., THE PERMITTEE MUST EMPLOY WATERTIGHT FORMS. THE FORMS SHALL BE DEWATERED PRIOR TO THE PLACEMENT OF THE CONCRETE. THE USE OF TREMIE CONCRETE IS ALLOWED, PROVIDED THAT IT COMPLIES WITH NEW YORK STATE WATER QUALITY STANDARDS.
  - i). NEW STORMWATER MANAGEMENT FACILITIES SHALL BE LOCATED OUTSIDE OF WATERS OF THE U.S. A VARIANCE OF THIS REQUIREMENT MAY BE REQUESTED WITH THE SUBMISSION OF A PCN. THE PCN MUST INCLUDE JUSTIFICATION WHICH DEMONSTRATES THAT AVOIDANCE AND MINIMIZATION EFFORTS HAVE BEEN MET.
  - j.) TO THE MAXIMUM EXTENT PRACTICABLE, THE PLACEMENT OF FILL IN WETLANDS MUST BE DESIGNED TO MAINTAIN PRE—CONSTRUCTION SURFACE WATER FLOWS/CONDITIONS BETWEEN REMAINING ON OR OFF—SITE WATERS AND TO PREVENT DRAINING OF THE WETLAND OR PERMANENT HYDROLOGIC ALTERATION. THIS MAY REQUIRE THE USE OF CULVERTS AND/OR OTHER MEASURES. FURTHERMORE, THE ACTIVITY MUST NOT RESTRICT OR IMPEDE THE PASSAGE OF NORMAL OR EXPECTED HIGH FLOWS (UNLESS THE PRIMARY PURPOSE OF THE FILL IS TO IMPOUND WATERS). THE ACTIVITY MAY ALTER THE PRE—CONSTRUCTION FLOWS/CONDITIONS IF IT CAN BE SHOWN THAT IT BENEFITS THE AQUATIC ENVIRONMENT (I.E. WETLAND RESTORATION AND/OR ENHANCEMENT).

- 5. NON-CONTAMINATION OF WATERS: ALL NECESSARY PRECAUTIONS SHALL BE TAKEN TO PRECLUDE CONTAMINATION OF ANY WETLAND WATERWAY OR GROUNDWATER BY SUSPENDED SOLIDS, RESINS, SEDIMENTS, FUELS, SOLVENTS, LUBRICANTS, EPOXY COATINGS, PAINTS, CONCRETE, LEACHATE, INADVERTENT RETURNS OF DRILLING MUDS (FRAC-OUTS) OR ANY OTHER ENVIRONMENTALLY DELETERIOUS MATERIALS ASSOCIATED WITH THE PROJECT.
- 6. ALL INCIDENTAL EXCAVATED SEDIMENTS AND REMOVED TREES/BRUSH SHALL BE DISPOSED UPLAND (NOT IN ANY WATERWAY, WETLAND, ETC.). THE CONTRACTOR SHALL BE RESPONSIBLE FOR PROPER DISPOSAL.
- 7. WATER QUALITY CERTIFICATION TO PREVENT THE UNINTENTIONAL INTRODUCTION OR SPREAD OF INVASIVE SPECIES THE CONTRACTOR SHALL ENSURE THAT ALL CONSTRUCTION EQUIPMENT BE CLEANED OF MUD, SEEDS, VEGETATION AND OTHER DEBRIS BEFORE ENTERING ANY APPROVED CONSTRUCTION AREA WITHIN WATERS OF THE U.S. WHEN USING CONSTRUCTION EQUIPMENT FOR PROJECTS AUTHORIZED UNDER THIS CERTIFICATION THE CONTRACTOR SHALL TAKE REASONABLE PRECAUTIONS TO PREVENT THE SPREAD OF AQUATIC INVASIVE SPECIES REQUIRED UNDER NYS LAW

8. TREE REMOVALS (OVER 6" DBH) AND TRIMMING TO ACCOMMODATE CONSTRUCTION WILL ONLY BE PERMITTED WITH PRIOR WAYNE COUNTY SOIL AND WATER CONSERVATION DISTRICT AND PROPERTY OWNER APPROVAL. ALL TREES REMOVED SHALL BE CUT AT GROUND LEVEL AND DEBRIS SUITABLY DISPOSED IN UPLAND AREAS. THE STUMPS AND ROOT SYSTEMS SHALL REMAIN.

Engineering, Architecture & Surveying, D.P.C.

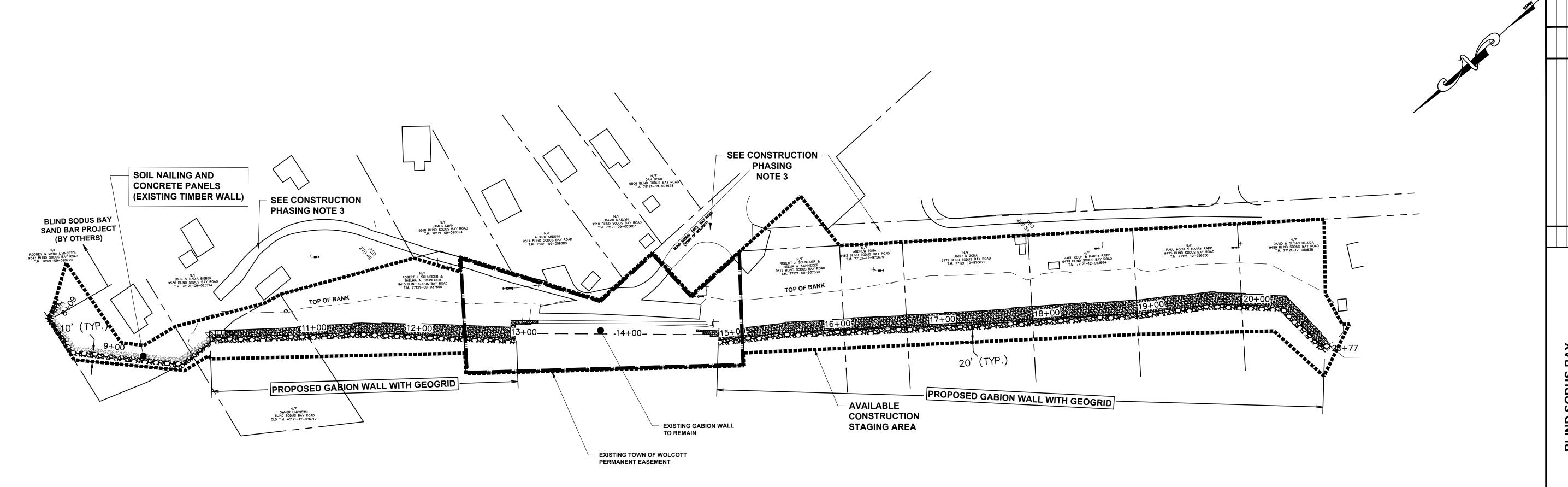
The Culver Road Armory, 145 Culver Road,
Suite 160, Rochester, New York 14620
Phone: 585-381-9250

BLIND SODUS BAY WESTERN BLUFF REDI PROJECT N OF WOLCOTT, WAYNE COUNTY

ENERAL PLAN AND NOTES

DRAWING ALTERATION
THE FOLLOWING IS AN EXCERPT FROM THE NEW YORK EDUCATION LAW ARTICLE 145 SECTION 7209 AND APPLIES TO THIS DRAWING.
"IT IS A VIOLATION OF THIS LAW FOR ANY PERSON UNLESS HE IS ACTING UNDER THE DIRECTION OF A LICENSED PROFESSIONAL ENGINEER OR LAND SURVEYOR TO ALTER AN ITEM
IN ANY WAY. IF AN ITEM BEARING THE SEAL OF AN ENGINEER OR LAND SURVEYOR IS ALTERED, THE ALTERING ENGINEER OR LAND SURVEYOR SHALL AFFIX TO THE ITEM HIS SEAL
AND THE NOTATION "ALTERED BY" FOLLOWED BY HIS SIGNATURE AND THE DATE OF SUCH ALTERATION AND A SPECIFIC DESCRIPTION OF THE ALTERATION".

Project No. **2317.20001** 



# **CONSTRUCTION PHASING NOTES:**

- 1. ALL CONSTRUCTION EQUIPMENT SHALL BE OPERATED FROM DRY LAND OR ON A BARGE. ANY BLUFF EXCAVATION FOR TEMPORARY CONSTRUCTION ACCESS SHALL BE RESTORED TO THE EXISTING ELEVATION.
- 2. OTHER THEN THE PERMITTED AREAS SHOWN ON THE PLANS, ALL TEMPORARY GROUND DISTURBANCE AND EMBANKMENTS SHALL BE LOCATED IN UPLAND AREAS ONLY (ABOVE GROUND ELEV. 247.30).
- 3. THE CONTRACTOR SHALL PHASE OPERATIONS TO ALLOW CONTINUOUS VEHICLE ACCESS TO PRIVATE PROPERTIES IN VICINITY OF THE PROJECT AREA.
- 4. CONSTRUCTION MATERIALS AND EQUIPMENT SHALL REMAIN 16 FEET MINIMUM FROM TOP OF EMBANKMENT SLOPE DURING CONSTRUCTION OF THE FIRST FOUR ROWS OF GABIONS.
- 5. ALL PAVED ROADS SHALL BE KEPT CLEAN OF MUD AND DEBRIS AT ALL TIMES.
- 6. EXISTING POSITIVE DRAINAGE SHALL BE MAINTAINED AT ALL TIMES.
- 7. MATERIALS, EQUIPMENT, AND VEHICLES SHALL NOT BE STORED OR PARKED OBSTRUCTING EXISTING ROADS AND DRIVEWAYS
- 8. NO NIGHT WORK IS PERMITTED.
- 9. THE CONTRACTOR SHALL RESTORE ALL DISTURBED AREAS IN KIND OR AS SPECIFIED ON THE PLANS.
- 10. LINEAR OPEN EXCAVATION PHASES FOR PROPOSED GABION BASKETS IS LIMITED TO A MAXIMUM 40 LF. THE NEXT OPEN EXCAVATION PHASE WILL NOT BE PERMITTED UNTIL THE TOP OF THE GABION WALL FOR THE PREVIOUS PHASE EXCEEDS EL. 256.0 (FIRST FOUR ROWS OF GABIONS).

Drawn By:

WFG
Checked By:
Scale:

O.P.C.

1" = 50'
Drawing Title
WFG
Checked By:

WFG
Checked By:

OBAPE:

WORK ZONE

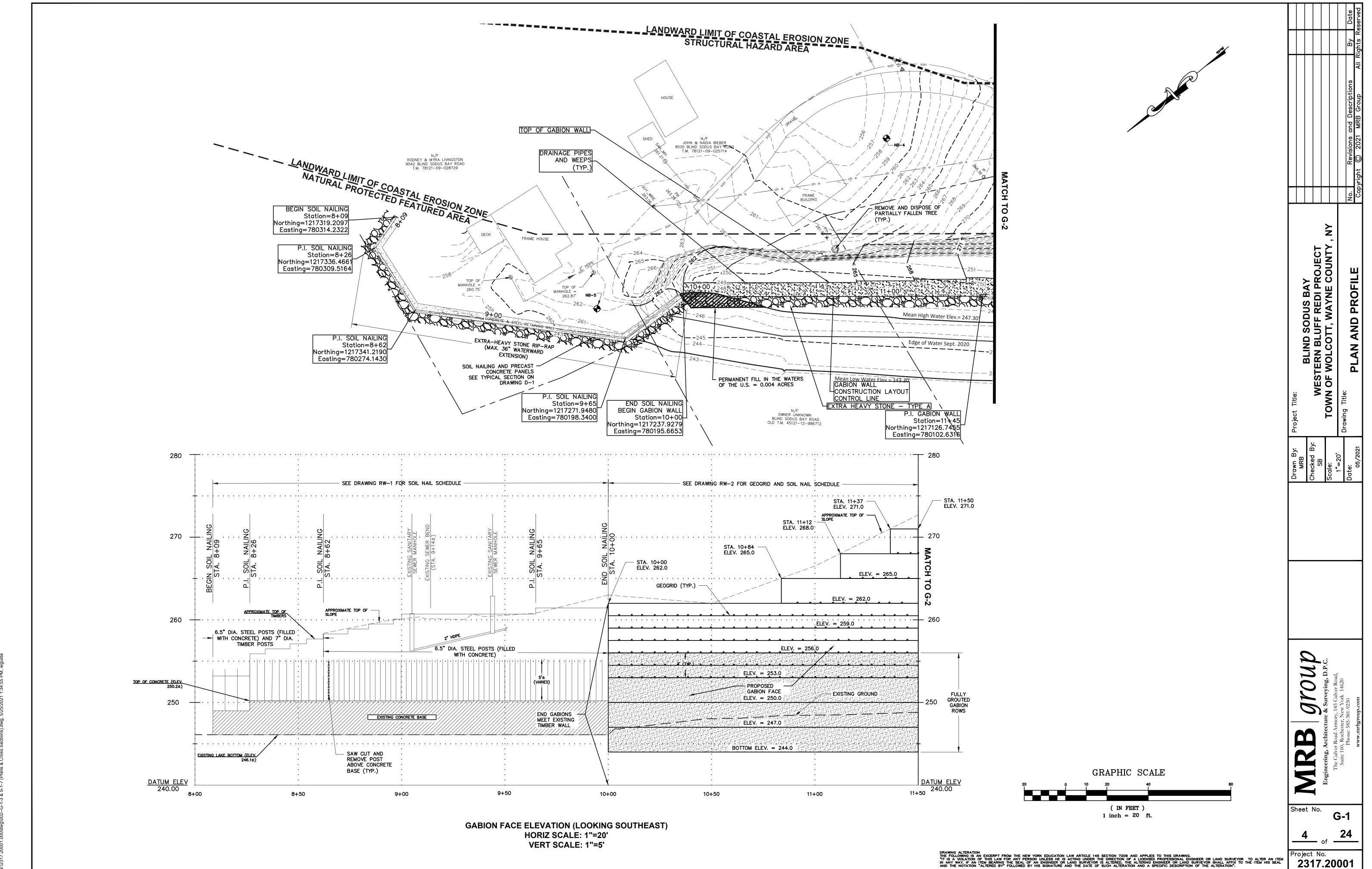
Engineering, Architecture & Surv The Culver Road Armory, 145 Cul Suite 160, Rochester, New York

WZTC-1 3 22

DRAWING ALTERATION
THE FOLLOWING IS AN EXCERPT FROM THE NEW YORK EDUCATION LAW ARTICLE 145 SECTION 7209 AND APPLIES TO THIS DRAWING.
"IT IS A VIOLATION OF THIS LAW FOR ANY PERSON UNLESS HE IS ACTING UNDER THE DIRECTION OF A LICENSED PROFESSIONAL ENGINEER OR LAND SURVEYOR TO ALTER AN ITEM IN ANY WAY, IF AN ITEM BEARING THE SEAL OF AN ENGINEER OR LAND SURVEYOR IS ALTERED, THE ALTERING ENGINEER OR LAND SURVEYOR SHALL AFFIX TO THE ITEM HIS SEAL AND THE NOTATION "ALTERED BY" FOLLOWED BY HIS SIGNATURE AND THE DATE OF SUCH ALTERATION AND A SPECIFIC DESCRIPTION OF THE ALTERATION".

Project No.

2317.20001



N:\2317.20001.000\dwg\002--G-1-3 & S-1-7 (Plans & Cross Sections).dwg, 5/25/2021 1:35:05 PM, wguida

N:\2317.20001.000\dwq\003--D-1 (Drainage Plans (between G&S)) dwg. 5/25/2021 1:35:09 PM. wguida

LEGEND: SOIL NAIL LOCATION; R38N HOLLOW BAR --- FINISHED GRADE AT TOP OF WALL --- TOP OF EXISTING CONCRETE ENCASEMENT --- BOTTOM OF EXISTING CONCRETE ENCASEMENT **SOIL NAIL ROW SOIL NAIL COLUMN** EL. 256.2' SOIL NAIL ELEVATIONS (TYP.)

Ad ALLOWABLE PULLOUT RESISTANCE (LB/FT) STA STATION ALONG SOIL NAIL WALL ALIGNMENT

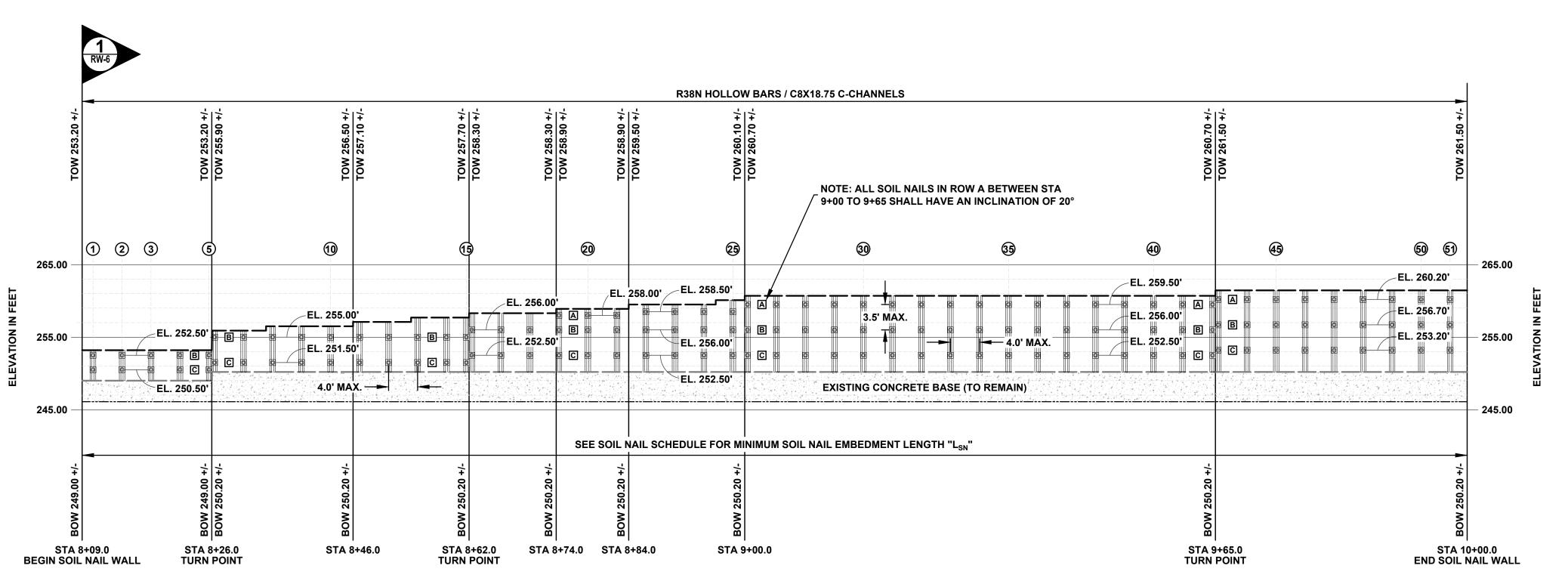
"L<sub>SN</sub>" MINIMUM SOIL NAIL EMBEDMENT LENGTH

TOW ELEVATION AT TOP OF SOIL NAIL WALL

**ELEVATION AT BOTTOM OF WALL AND TOP OF EXISTING CONCRETE ENCASEMENT** 

> (2) C8x18.75 C-CHANNELS ON BOTH SIDES OF SOIL NAIL COLUMNS

> > PROFILE SCALE 1" = 10' 0 5 10 FEET



## SOIL NAIL WALL STA 8+09.0 TO 10+00.0: SOIL NAIL PLACEMENT

			SOI	L NAIL SCHED	ULE			
STATION	ROW	COLUMN	MIN. LENGTH "L <sub>SN</sub> " (FT)	INCLINATION ANGLE	MAX. HORIZONTAL SPACING (FT)	MIN. DRILL HOLE SIZE (IN)	HOLLOW BAR SIZE	Ad (LB/FT)
8+09.0 TO 8+26.0	В	1 - 5	8	15°	4	5	R38N	1414
0+09.0 10 0+26.0	С	7 1-5	8	15	4	<b>5</b>	KSON	1414
8+26.0 TO 8+62.0	В	6 - 15	10	15°	9 4	5	R38N	1414
0+20.0 10 0+02.0	С	0 - 15	10	15° 4	3	KSON	1414	
8+62.0 TO 8+74.0	8+74.0 B 16 - 18 12 15° 4	5	R38N	1414				
0+02.0 10 0+74.0		3		1414				
	Α		14				R38N	1178
8+74.0 TO 9+00.0	В	19 - 25	12	15°	4	5		1414
	С		11					
	Α		15	20°				1178
9+00.0 TO 9+65.0	В	26 - 42	14	15°	<b>d</b> 4	5	R38N	1414
	С	7	14	15				
	Α		17					943
9+65.0 TO 10+00.0	В	43 - 51	16	15°	4	5	R38N	4444
	С	7	16					1414

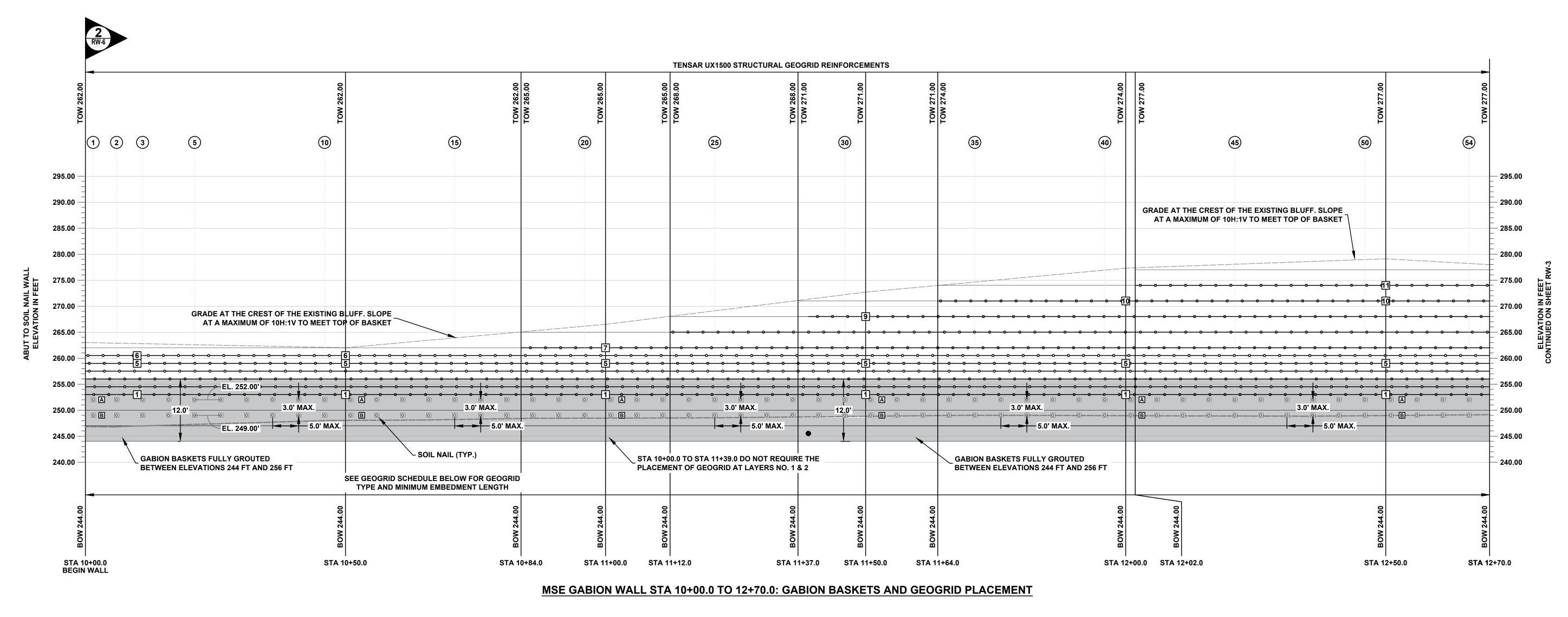
BLIND SODUS BAY WESTERN BLUFF REDI PROJECT TOWN OF WOLCOTT, WAYNE COUNTY

SOIL NAIL

Sheet No. RW-1

Terracon
Consulting Engineers and Scientists

Project No. **65215077** 



WALL STATION	TOTAL HEIGHT (FT)	LAYER NO.	GEOGRID TYPE	MINIMUM GEOGRID EMBEDMENT LENGTH "L" (FT)	LONG TERM DESIGN STRENGTH (LB/FT) <sup>1</sup>
40.00 TO 40.04.0	18.0	1 - 5	TENSAR UX1500	11.5	2403
10+00 TO 10+84.0	10.0	6	TENSAR UX1500	13.5	2403
10+84.0 TO 11+12.0	21.0	1 - 6	TENSAR UX1500	13.5	2403
	21.0	7	TENSAR UX1500	15.0	2403
44:40.0 TO 44:07.0	24.0	1 - 7	TENSAR UX1500	15.0	2402
11+12.0 TO 11+37.0		8		17.0	2403
11+37.0 TO 11+64.0	07.0	1 - 5	TENCAD LIVAEOO	15.0	2403
11+37.0 10 11+64.0	27.0	6 - 9	TENSAR UX1500	18.5	2403
44 : C4 0 TO 40 : 00 0	20.0	1 - 7	TENCAD UV4500	18.5	2402
11+64.0 TO 12+02.0	30.0	8 - 10	TENSAR UX1500	23.0	2403
42±02 0 TO 42±70 0	22.0	1 - 7	TENCAD HV4500	18.5	2402
12+02.0 TO 12+70.0	33.0	8 - 11	TENSAR UX1500	23.0	2403

GEOGRID SCHEDULE					
LAYER NO.	ELEVATION (FT)				
1	253.0				
2	254.5				
3	256.0				
4	257.5				
5	259.0				
6	260.5				
7	262.0				
8	265.0				
9	268.0				
10	271.0				
11	274.0				

SOIL NAIL SCHEDULE								
STATION	ROW	COLUMN	MIN. BONDED LENGTH "L <sub>B</sub> " (FT) <sup>1</sup>	INCLINATION ANGLE	MAX. HORIZONTAL SPACING (FT)	MIN. DRILL HOLE SIZE (IN)	HOLLOW BAR SIZE	Ad (LB/FT)
10+00.0 TO 11+12.0	Α	1 - 23	8	4E° E		5	R38N	1414
10+00.0 10 11+12.0	00.0 TO 11+12.0 B 1 - 23 8 15° 5	Э	KJON	1414				
11+12.0 TO 11+64.0	Α	24 - 33	11	15°	5	5	R38N	1414
11+12.0 10 11+04.0	В	24 - 33	11	15				1414
11+64.0 TO 12+02.0	Α	34 - 41	12	15°	5	5 5	R38N	1414
11+04.0 10 12+02.0	В	34 - 41	12	15				
12±02 0 TO 12±70 0	A A	42 - 54	14	15°	5	5	R38N	4.44.4
12+02.0 TO 12+70.0 B	В	42 - 34	14	10				1414
NOTES: 1. TOTAL LENGTH OF	SOIL NAIL WILL VA	ARY BASED ON DIST	ANCE FROM EXISTIN	G GRADE TO FACE	OF WALL.			

EGEND:	

GABION BASKETS
GROUTED GABION BASKETS
EXISTING GABION BASKETS
TENSAR UX1500 STRUCTURAL GEOGRID
FINISHED GRADE AT THE CREST OF EXISTING BLUFF AT TOP OF WALL
FINISHED GRADE AT BOTTOM OF WALL
STA STATION ALONG RETAINING WALL ALIGNMENT
EL. 249.0' SOIL NAIL ELEVATIONS (TYP.)

SOIL NAIL ROW

1 GEOGRID LAYER

SOIL NAIL LOCATION; R38N HOLLOW BAR

(1) SOIL NAIL COLUMN

"L" MINIMUM GEOGRID EMBEDMENT LENGTH

TOW ELEVATION AT TOP OF WALL

BOW ELEVATION AT BOTTOM OF WALL

"LB" MINIMUM BONDED SOIL NAIL LENGTH


Terracon
Consulting Engineers and Scientists
4685 South Ash Avenue, Suite H-4
Tempe, AZ 852

Sheet No. RW-2

9 of 24

Project No.

65215077



MSE WALL DESIGN - GEOGRID SCHEDULE						
WALL STATION	TOTAL EIGHT (FT)	LAYER NO.	GEOGRID TYPE	MINIMUM GEOGRID EMBEDMENT LENGTH "L" (FT)	LONG TERM DESIGN STRENGTH (LB/FT) <sup>1</sup>	
12+70.0 TO 12+91.0	33.0	1 - 7	TENSAR UX1500	18.5	2403	
12+70.0 10 12+91.0		8 - 11	TENSAR UX 1500	23.0	<b>2403</b>	
44.9C 0 TO 45.40 0	07.0	1 - 5	TENCAD HV4500	15.0	2402	
14+86.0 TO 15+40.0	27.0	6 - 9	TENSAR UX1500	18.5	2403	

GEOGRID SCHEDULE					
LAYER NO.	ELEVATION (FT)				
1	253.0				
2	254.5				
3	256.0				
4	257.5				
5	259.0				
6	260.5				
7	262.0				
8	265.0				
9	268.0				
10	271.0				
11	274 0				

SOIL NAIL SCHEDULE								
STATION	ROW	COLUMN	MIN. BONDED LENGTH "L <sub>B</sub> " (FT) <sup>1</sup>	INCLINATION ANGLE	MAX. HORIZONTAL SPACING (FT)	MIN. DRILL HOLE SIZE (IN)	HOLLOW BAR SIZE	Ad (LB/FT)
12+70.0 TO 12+91.0	Α	- 55 - 59	14	15°	5	5	R38N	1414
12+70.0 10 12+91.0	В	55 - 59	14					
14+86.0 TO 15+40.0	Α	60 - 70	11	15°		_	R38N	1414
	В	80 - 70	11	15	5	5	KJON	
NOTES:								
<u>1. TOTAL LENGTH OF</u>	SOIL NAIL WILL V	ARY BASED ON DIST	ANCE FROM EXISTIN	G GRADE TO FACE	OF WALL.			

:G	ΕI	N	D	:	
				•	

GABION BASKETS
GROUTED GABION BASKETS
EXISTING GABION BASKETS

TENSAR UX1500 STRUCTURAL GEOGRID

FINISHED GRADE AT THE CREST OF EXISTING BLUFF AT TOP OF WALL

FINISHED GRADE AT BOTTOM OF WALL

STA STATION ALONG RETAINING WALL ALIGNMENT

EL. 249.0' SOIL NAIL ELEVATIONS (TYP.)

A SOIL NAIL ROW

1 GEOGRID LAYER

**SOIL NAIL LOCATION; R38N HOLLOW BAR** 

(1) SOIL NAIL COLUMN

"L" MINIMUM GEOGRID EMBEDMENT LENGTH

TOW ELEVATION AT TOP OF WALL

BOW ELEVATION AT BOTTOM OF WALL

"L<sub>B</sub>" MINIMUM BONDED SOIL NAIL LENGTH

Terracon
Consulting Engineers and Scientists

4685 South Ash Avenue, Suite H-4

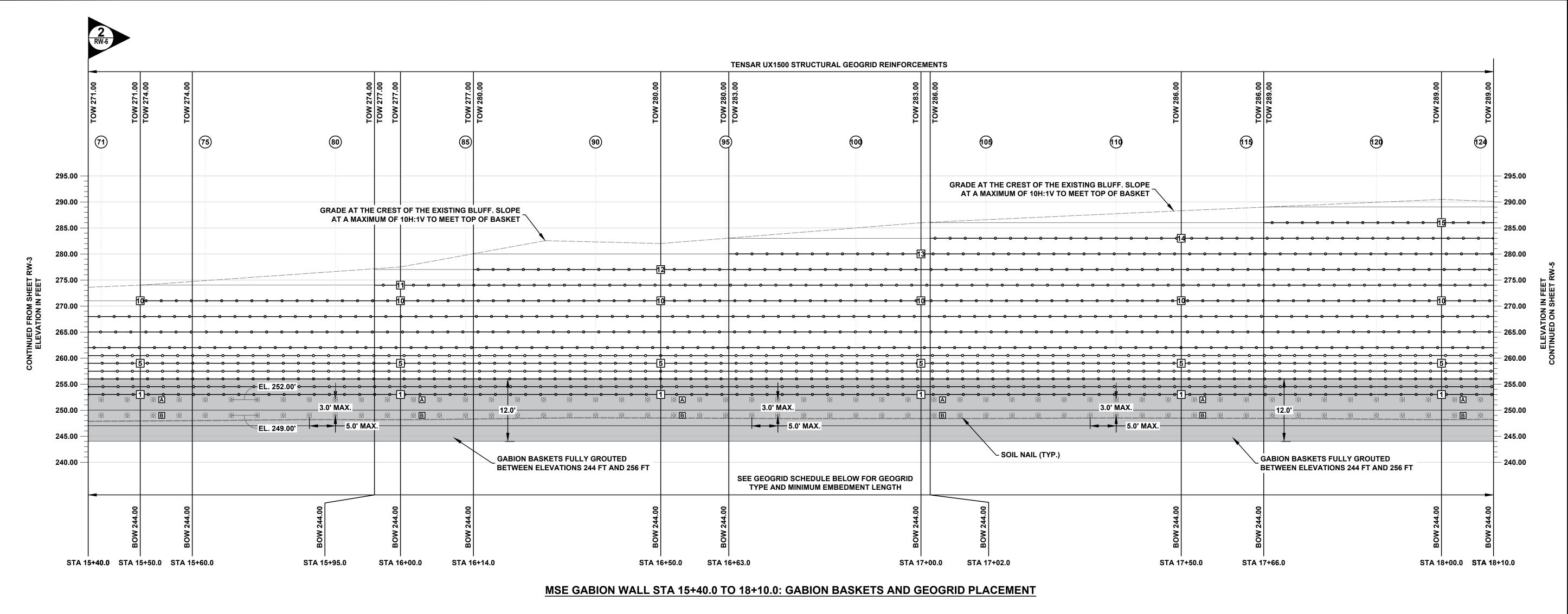
Tempe, AZ 852
PH. (480) 897-8200

FAX. (480) 897-8200

Sheet No. RW-3

10 of 24

Project No. 65215077




WALL STATION	TOTAL HEIGHT (FT)	LAYER NO.	GEOGRID TYPE	MINIMUM GEOGRID EMBEDMENT LENGTH "L" (FT)	LONG TERM DESIGN STRENGTH (LB/FT) <sup>1</sup>
15+40.0 TO 15+50	27.0	1 - 5	TENSAR UX1500	15.0	2403
15+40.0 10 15+50	27.0	6 - 9	TENSAR UX 1500	18.5	2403
15+50.0 TO 15+95.0	30.0	1 - 7	TENSAR UX1500	18.5	2403
15+50.0 10 15+95.0	30.0	8 - 10	TENSAR UX 1500	23.0	2403
15+95.0 TO 16+14.0	33.0	1 - 7	TENSAR UX1500	18.5	2403
15+95.0 10 16+14.0	33.0	8 - 11	T IENSAR UX1500	23.0	2403
		1		17.0	
		2 - 3		18.5	
16+14.0 TO 16+63.0	36.0	4 - 7	TENSAR UX1500	20.0	2403
		8 - 9		23.0	
		10 - 12		26.0	
		1	TENSAR UX1500	20.0	
16+63.0 TO 17+02.0	39.0	2 - 7		21.5	2403
10-03.0 10 17-02.0	39.0	8 - 9		25.0	2403
		10 - 13		27.0	
		1 - 7		21.5	
17+02.0 TO 17+66.0	42.0	8 - 9	TENSAR UX1500	25.0	2403
		10 - 14		27.0	
		1 - 7		21.5	
17+66.0 TO 18+10.0	45.0	8 - 10	TENCAR HY4500	25.0	2403
17+00.0 10 18+10.0	45.0	11 - 14	TENSAR UX1500	27.0	2403
	Γ	15		30.0	

GEOGRID SCHEDULE						
LAYER NO.	ELEVATION (FT)					
1	253.0					
2	254.5					
3	256.0					
4	257.5					
5	259.0					
6	260.5					
7	262.0					
8	265.0					
9	268.0					
10	271.0					
11	274.0					
12	277.0					
13	280.0					
14	283.0					
15	286.0					

SOIL NAIL SCHEDULE									
STATION	ROW	COLUMN	MIN. BONDED LENGTH "L <sub>B</sub> " (FT) <sup>1</sup>	INCLINATION ANGLE	MAX. HORIZONTAL SPACING (FT)	MIN. DRILL HOLE SIZE (IN)	HOLLOW BAR SIZE	Ad (LB/FT)	
15+40.0 TO 15+50.0	A B	71 - 72	11	15°	5	5	R38N	1414	
15+50.0 TO 15+95.0	A B	73 - 81	12 12	15°	5	5	R38N	1414	
15+95.0 TO 16+14.0	A B	82 - 85	14 14	15°	5	5	R38N	1414	
16+14.0 TO 16+63.0	A B	86 - 95	18 18	15°	5	5	R38N	1414	
16+63.0 TO 17+02.0	A B	96 - 102	25 25	15°	5	5	R38N	1414	
17+02.0 TO 17+66.0	A B	103 - 115	27 27	15°	5	5	R38N	1414	
17+66.0 TO 18+10.0	A B	116 - 124	29 29	15°	5	5	R38N	1414	

LEGEND:		
GABION BASKETS	A	SOIL NAIL ROW
GROUTED GABION BASKETS	1	GEOGRID LAYER
EXISTING GABION BASKETS		SOIL NAIL LOCATION; R38N HOLLOW BAR
<b>── TENSAR UX1500 STRUCTURAL GEOGRID</b>	1	SOIL NAIL COLUMN
FINISHED GRADE AT THE CREST OF EXISTING BLUFF AT TOP OF WALL	"L"	MINIMUM GEOGRID EMBEDMENT LENGTH
FINISHED GRADE AT BOTTOM OF WALL	TOW	ELEVATION AT TOP OF WALL
STA STATION ALONG RETAINING WALL ALIGNMENT	BOW	ELEVATION AT BOTTOM OF WALL
EL. 249.0' SOIL NAIL ELEVATIONS (TYP.)	"L <sub>B</sub> "	MINIMUM BONDED SOIL NAIL LENGTH

OW BAR		Engineering, Architecture & Surveying, D.P.C.
ENGTH		Sheet No.
ЭТН	Consulting Engineers and Scientists  4685 South Ash Avenue, Suite H-4 Tempe, AZ 85282 PH. (480) 897-8200 FAX. (480) 897-1133	11 of - Project No. 652150
	177. (400) 037-0200 177. (400) 037-1103	33_3



STATION	TOTAL HEIGHT (FT)	LAYER NO.	GEOGRID TYPE	MINIMUM GEOGRID EMBEDMENT LENGTH "L" (FT)	LONG TERM DESIGN STRENGTH (LB/FT) <sup>1</sup>		
		1 - 7		21.5	2403		
40.40.0 TO 40.00.0	1 45 0	8 - 10	TENOAD UVASOO	25.0			
18+10.0 TO 18+38.0	45.0	11 - 14	TENSAR UX1500	27.0			
		15		30.0			
		1 - 7		21.5	2403		
18+38.0 TO 19+26.0	42.0	8 - 9	TENSAR UX1500	25.0			
		10 - 14		27.0			
		1		20.0	2403		
10 1 2 C O TO 40 1 C 4 O	] 20.0	2 - 7	TENCAD HY4500	21.5			
19+26.0 TO 19+61.0	39.0	8 - 9	TENSAR UX1500	25.0			
		10 - 13		27.0			
	36.0	1	1 2 - 3 4 - 7 8 - 9 10 - 12	17.0			
		2 - 3		18.5			
19+61.0 TO 19+89.0		4 - 7		20.0	2403		
		8 - 9		23.0	I		
		10 - 12		26.0	1		
19+89.0 TO 20+06.0	33.0	1 - 7	TENSAR UX1500	18.5	2403		
19-09.0 10 20-06.0		8 - 11	T IENSAR UX1500	23.0	2403		
20 LOC 0 TO 20 LOA 0	30.0	1 - 7	TENCAD UV4500	18.5	2402		
20+06.0 TO 20+24.0		8 - 10	TENSAR UX1500	23.0	2403		
20 1 24 0 TO 20 1 22 0	27.0	1 - 5	TENSAR UX1500	15.0	0.400		
20+24.0 TO 20+33.0		6 - 9	TENSAR UX1500	18.5	2403		
00 · 00 0 TO 00 · 45 0	25.5	1 - 4	TENOAD UV4500	15.0	0.400		
20+33.0 TO 20+45.0		5 - 8	TENSAR UX1500	18.5	2403		
00.450.70.00.55	24.0	1 - 4	TENCAD HV4500	15.0	2402		
20+45.0 TO 20+77.0		5 - 7	TENSAR UX1500	18.5	2403		
OTES: THE LONG TERM DE							

SEOGRID	SCHEDULE		SOIL NAIL SCHEDULE								
AYER NO.	ELEVATION (FT)	STATION	ROW	COLUMN	MIN. BONDED	INCLINATION	MAX. HORIZONTAL	MIN. DRILL HOLE	HOLLOW BAR SIZE	Ad (LB/FT)	
1	253.0	017111011			LENGTH "L <sub>B</sub> " (FT) <sup>1</sup>	ANGLE	SPACING (FT)	SIZE (IN)	THOUSAN GILL		
2	254.5	18+10.0 TO 18+38.0	Α	125 - 130	29	15°	5	5	R38N	1414	
3	256.0	1041010101010	В	.20 .00	29						
4	257.5	18+38.0 TO 19+26.0	Α	131 - 147	27	15°	5	5	R38N	1414	
5	259.0	10130.0 10 19120.0	В	101 141	27						
6	260.5	19+26.0 TO 19+61.0	Α	148 - 154	25	15°	5	5	R38N	1414	
7	262.0	19120.0 10 19101.0	В	140 - 104	25						
8	265.0	19+61.0 TO 19+89.0	Α	155 - 160	18	15°	5	5	R38N	1414	
9	268.0	13 10 10 10 10 10 10	В	100 100	18		, and the second		110011		
10	271.0	19+89.0 TO 20+17.0	Α	161 - 165	14	15°	5	5	R38N	1414	
11	274.0	13 103.0 10 20 17.0	В	101 - 100	14				ROOM		
12	277.0	20+17.0 TO 20+33.0	Α	166 - 169	11	15°	5	5	R38N	1414	
13	280.0		В	100 - 100	11		<u> </u>		110011	1717	
14	283.0	20+33.0 TO 20+73.0	Α	170 - 177	13	15°		5	R38N	1414	
15	286.0	20.33.0 10 20.73.0	В	",3-1//	13	10		3		1717	

1. TOTAL LENGTH OF SOIL NAIL WILL VARY BASED ON DISTANCE FROM EXISTING GRADE TO FACE OF WALL

EGEND:	

**GABION BASKETS** 

GROUTED GABION BASKETS

EXISTING GABION BASKETS

**──** TENSAR UX1500 STRUCTURAL GEOGRID

--- FINISHED GRADE AT THE CREST OF EXISTING BLUFF AT TOP OF WALL

--- FINISHED GRADE AT BOTTOM OF WALL

STA STATION ALONG RETAINING WALL ALIGNMENT

EL. 249.0' SOIL NAIL ELEVATIONS (TYP.)

A SOIL NAIL ROW

**GEOGRID LAYER** 

SOIL NAIL LOCATION; R38N HOLLOW BAR

SOIL NAIL COLUMN

"L" MINIMUM GEOGRID EMBEDMENT LENGTH

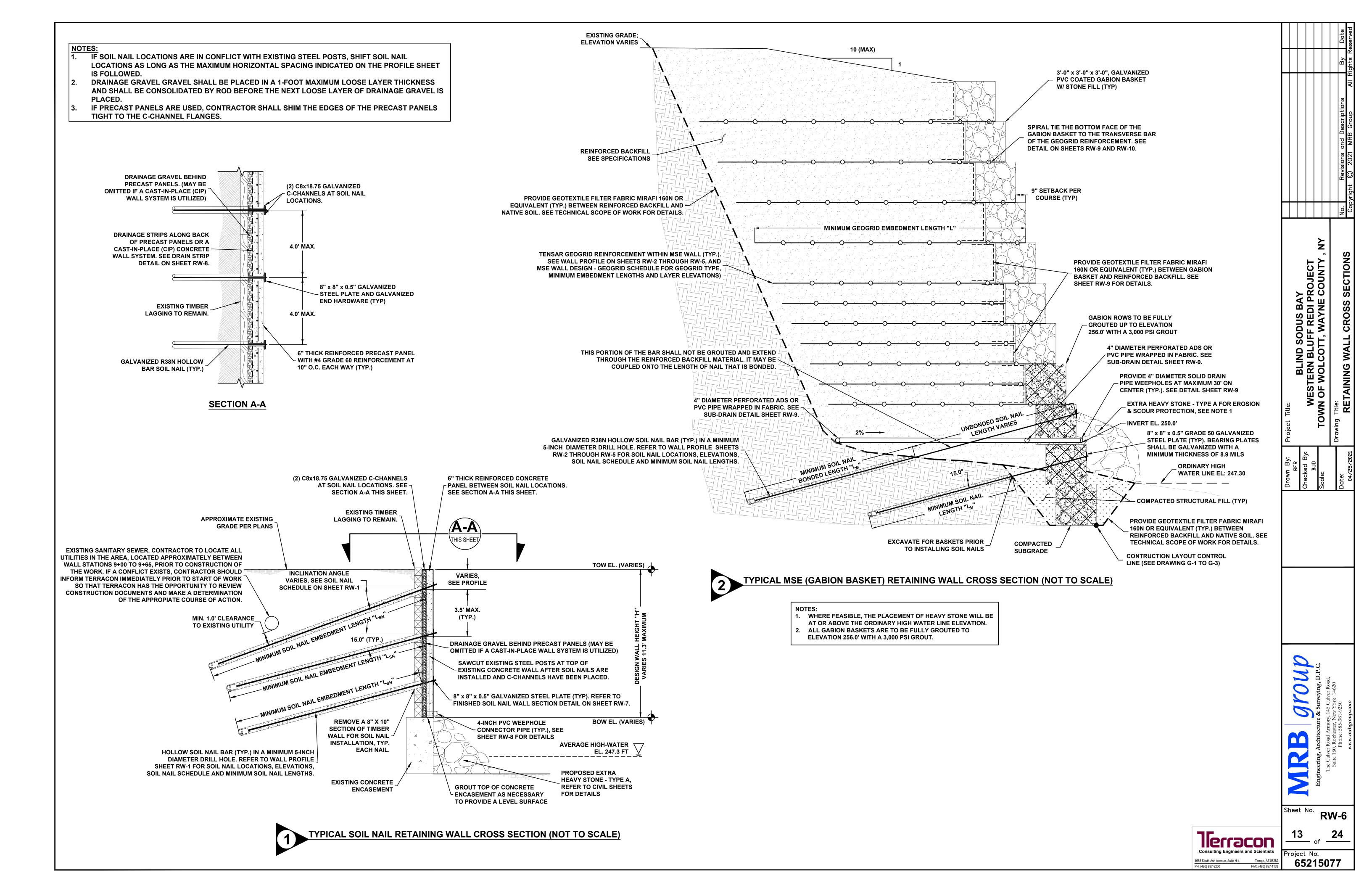
TOW ELEVATION AT TOP OF WALL

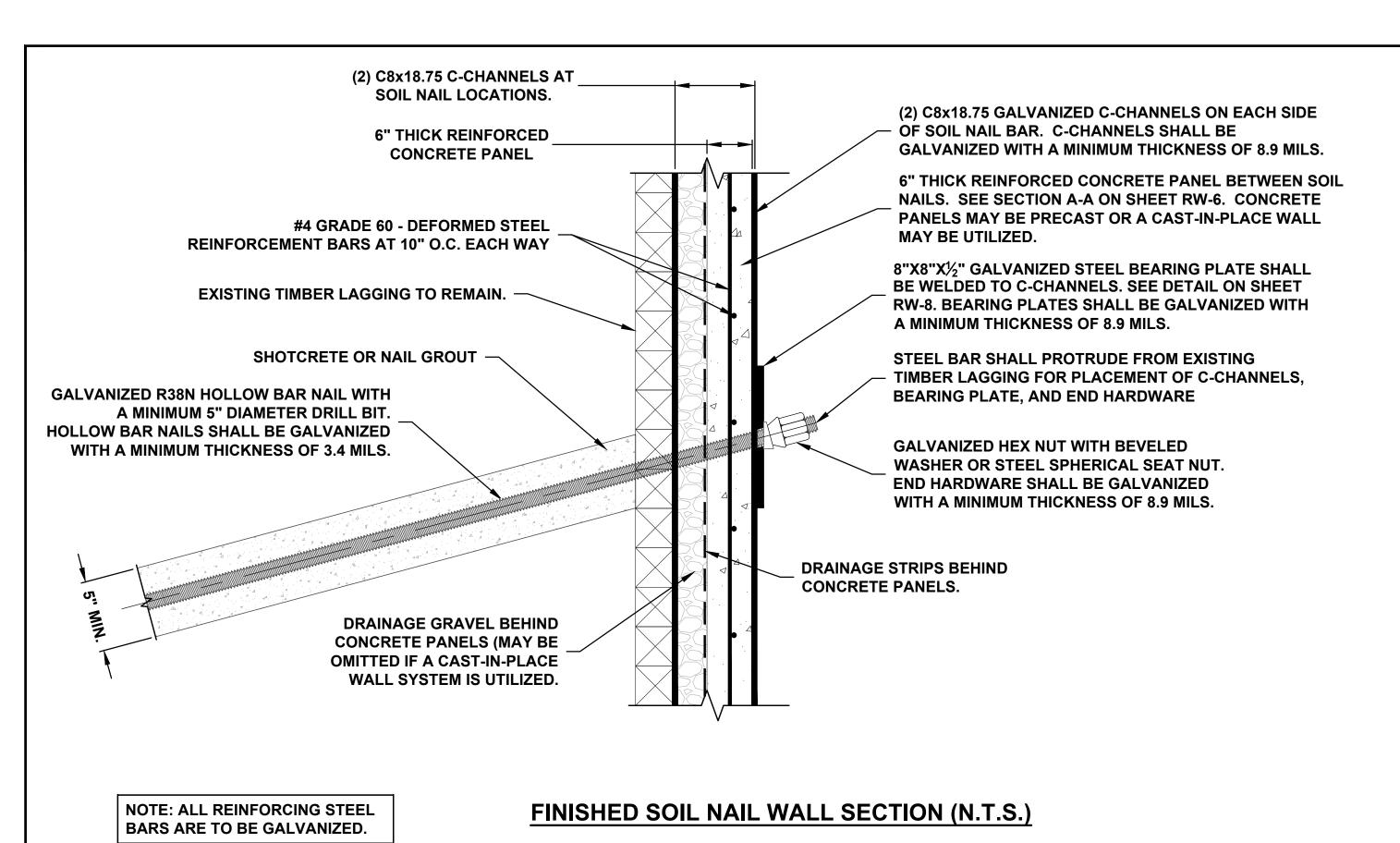
BOW ELEVATION AT BOTTOM OF WALL

"LB" MINIMUM BONDED SOIL NAIL LENGTH

Sheet No. RW-5

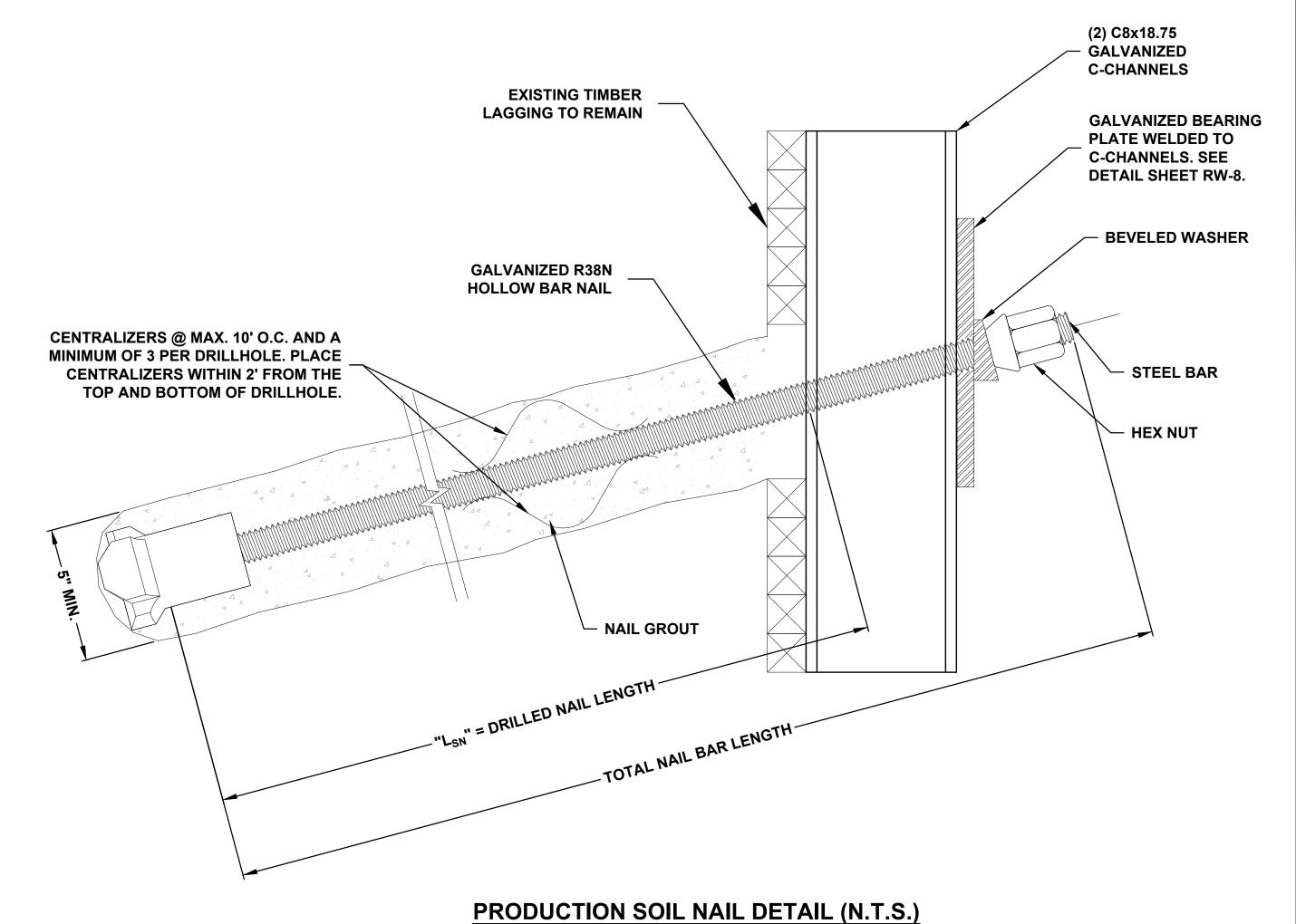
roject No. 65215077





1. DRAINAGE GRAVEL GRAVEL SHALL BE PLACED IN A 1-FOOT MAXIMUM LOOSE LAYER THICKNESS
AND SHALL BE CONSOLIDATED BY ROD BEFORE THE NEXT LOOSE LAYER OF DRAINAGE GRAVEL IS
PLACED.

. IF PRECAST PANELS ARE USED, CONTRACTOR SHALL SHIM THE EDGES OF THE PRECAST PANELS TIGHT TO THE C-CHANNEL FLANGES.



TO READOUT

JACK
HYDRAULIC PUMP
AND PRESSURE GAUGE

DIAL GAUGES ATTACHED
TO SUPPORTS
INDEPENDENT OF WALL

WOOD CRIBBING AND STEEL BEARING PLATE

BONDED LENGTH

WOOD CRIBBING AND STEEL BEARING PLATE

Consulting Engineers and Scientists

4685 South Ash Avenue. Suite H-4

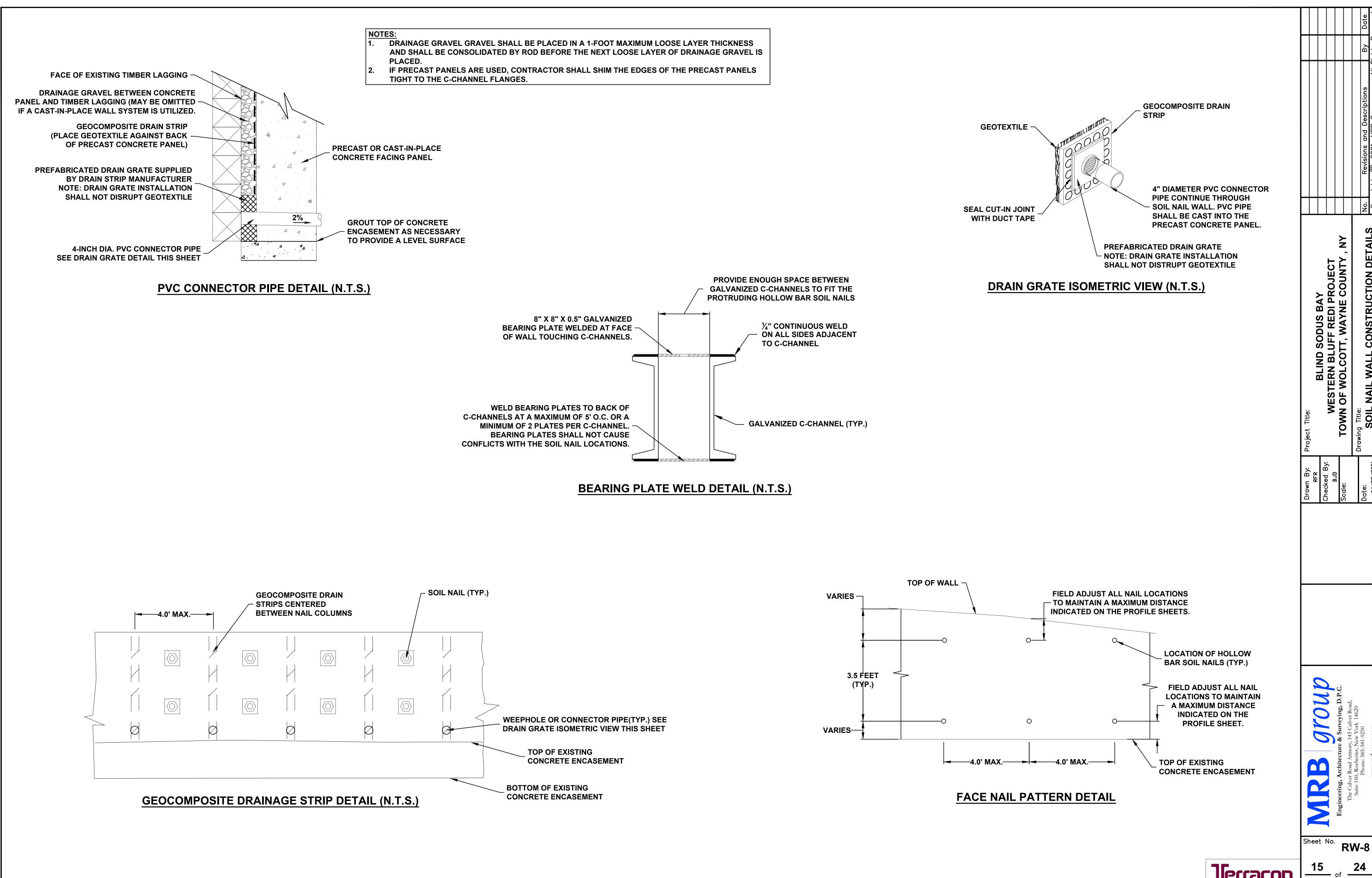
Tempe. AZ 85282

14 of 24

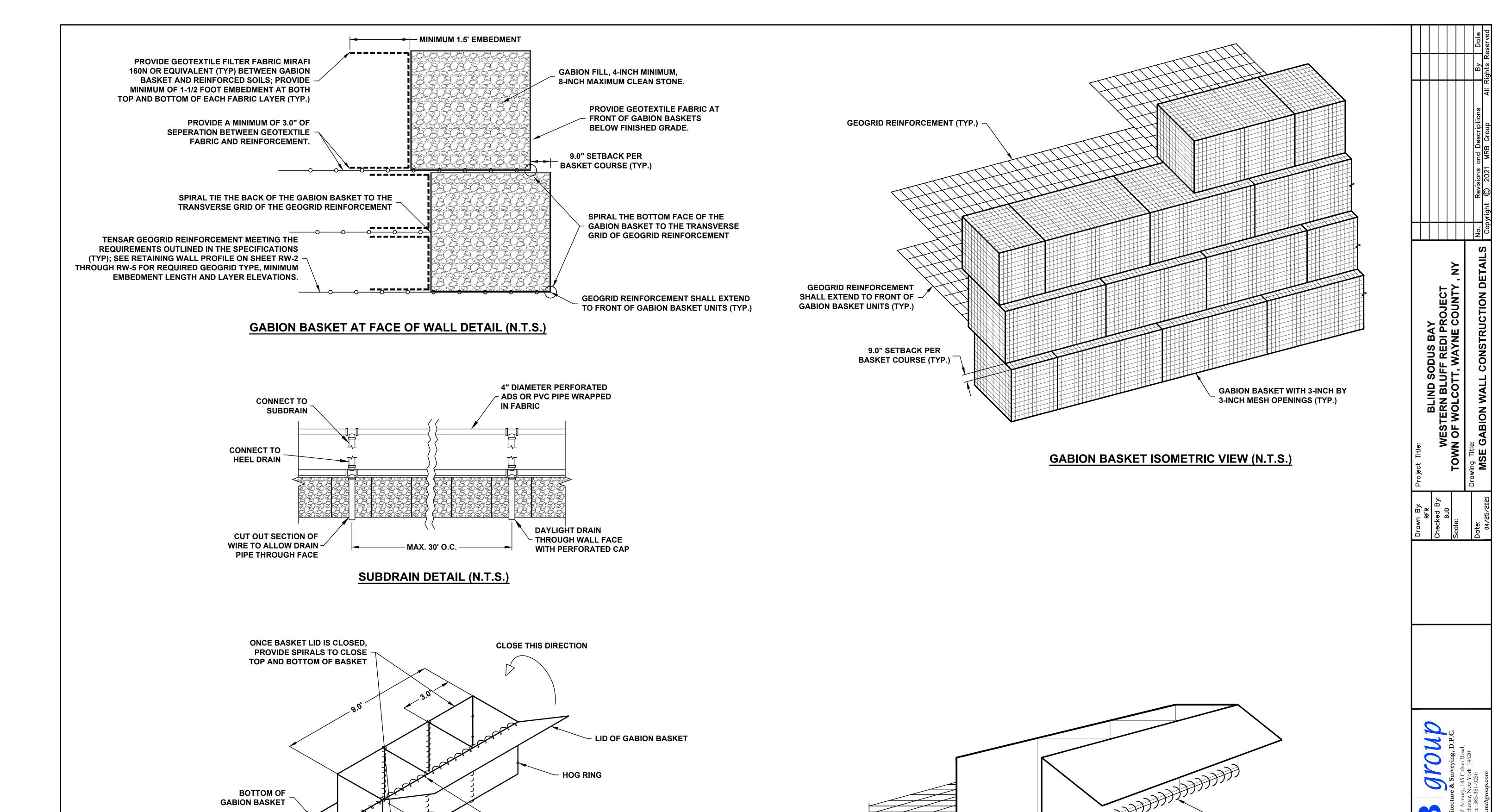
65215077

BLIND SODUS BAY WESTERN BLUFF REDI PROJECT TOWN OF WOLCOTT, WAYNE COUNTY

VERIFICATION/PROOF TEST SOIL NAIL DETAIL (N.T.S.)



llerracor 65215077



LINE UP THE BOTTOM FACE OF THE GABION BASKET WITH THE FIRST TRANSVERSE GRID OF THE GEOGRID.

TOP AND BOTTOM HINGE SPIRALS,

AND VERTICAL SIDE SPIRALS ARE

FACTORY INSTALLED.

**TYPICAL GABION DETAIL (N.T.S.)** 

**CLOSE THIS DIRECTION** 

**Terracon** 

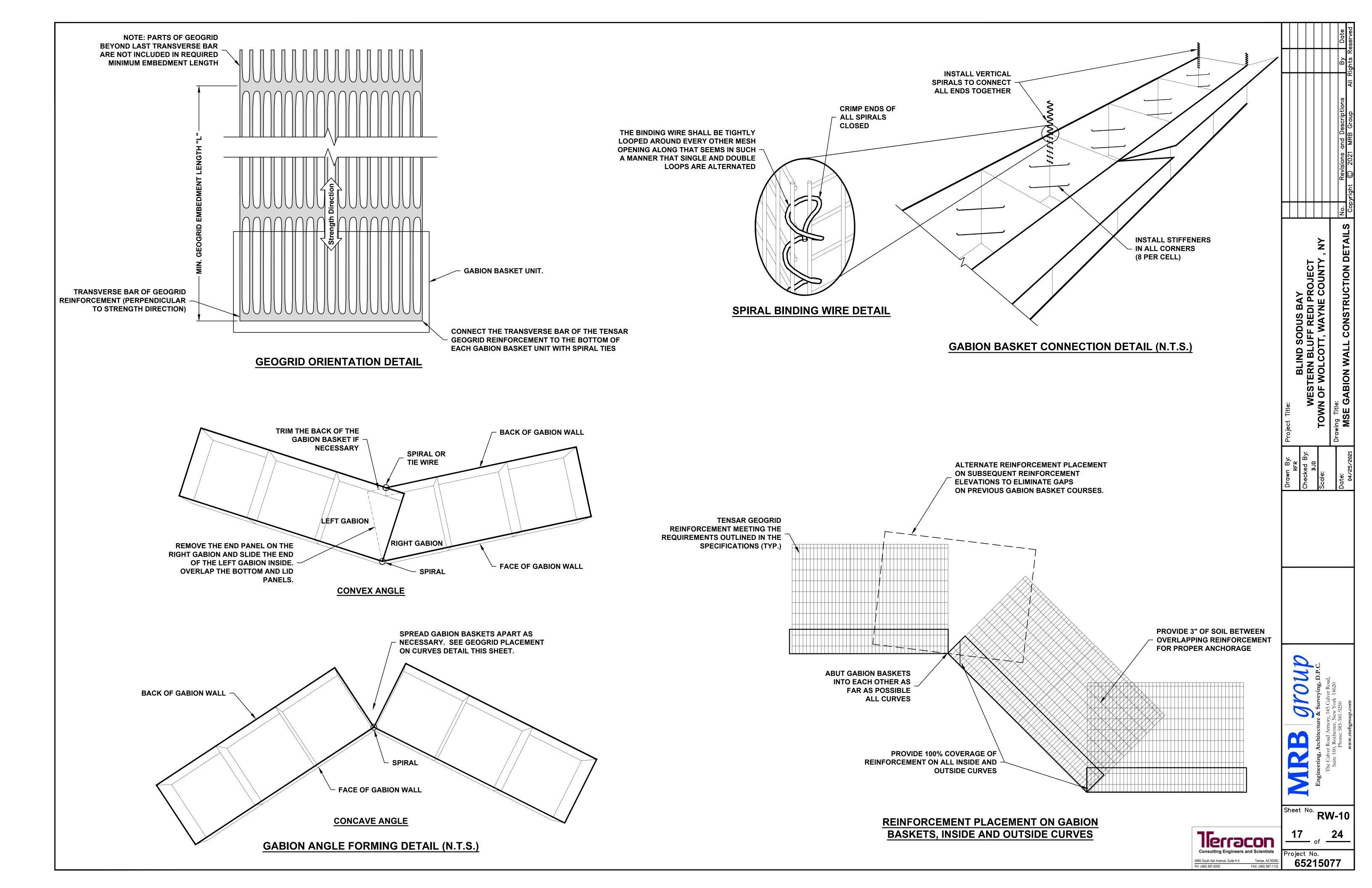
SPIRAL TIE THE BOTTOM FACE OF THE

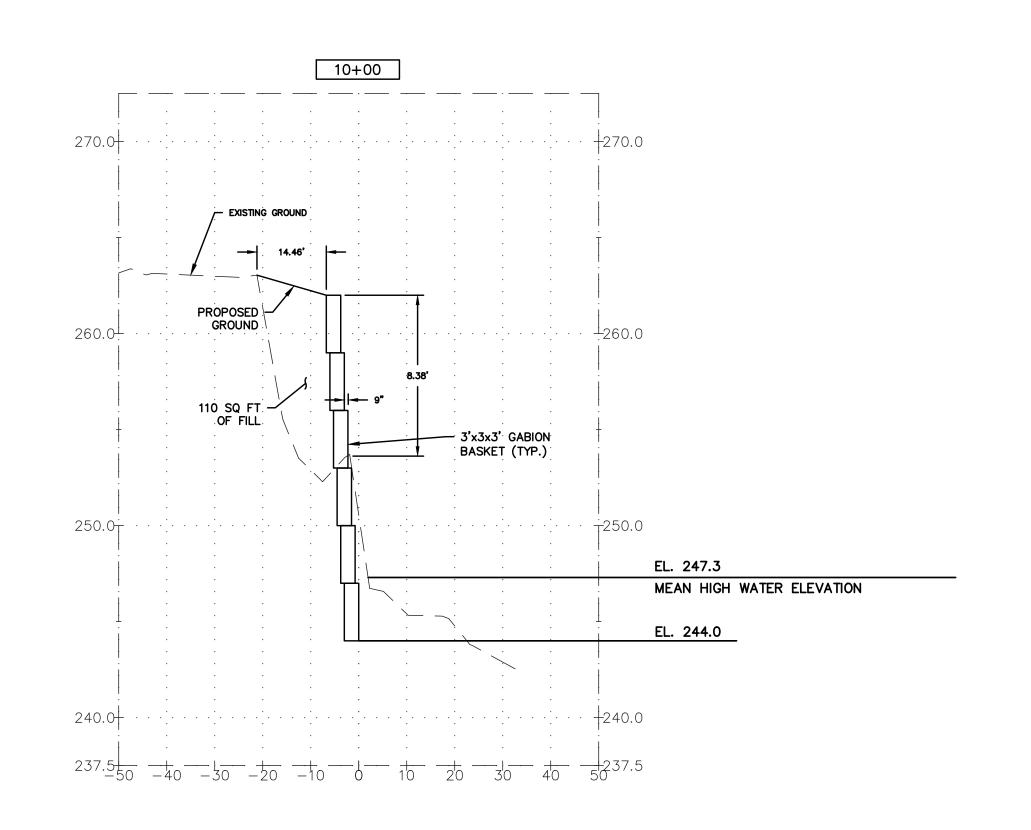
**GABION BASKET TO GEOGRID CONNECTION DETAIL (N.T.S.)** 

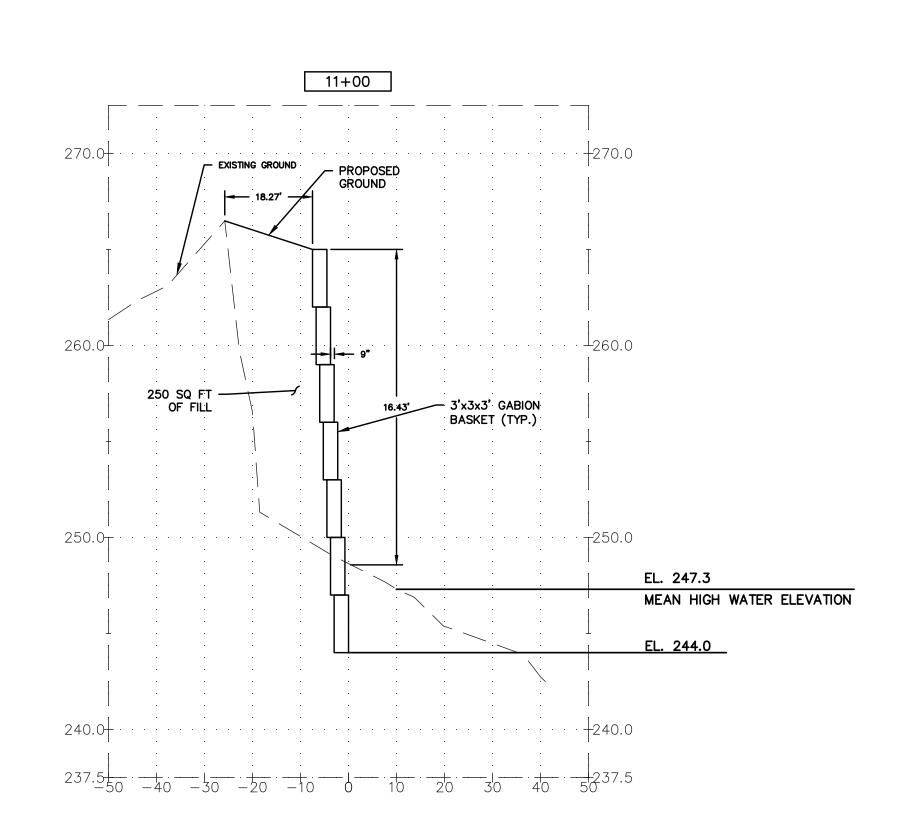
GABION BASKET TO THE TRANSVERSE GRID OF THE GEOGRID REINFORCEMENT.

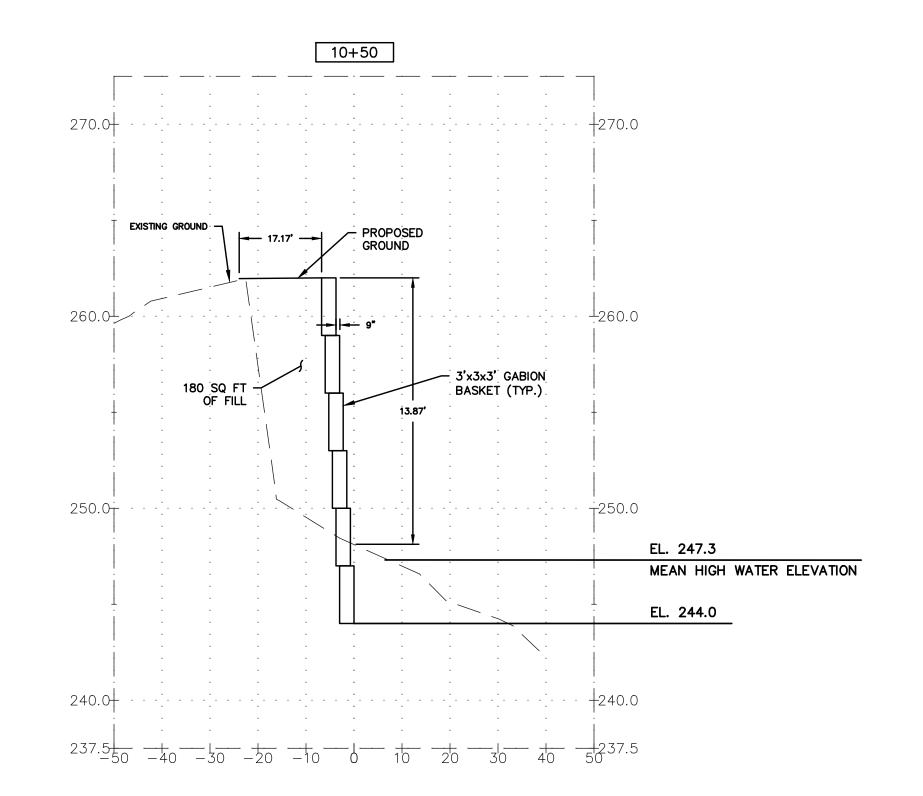
65215077

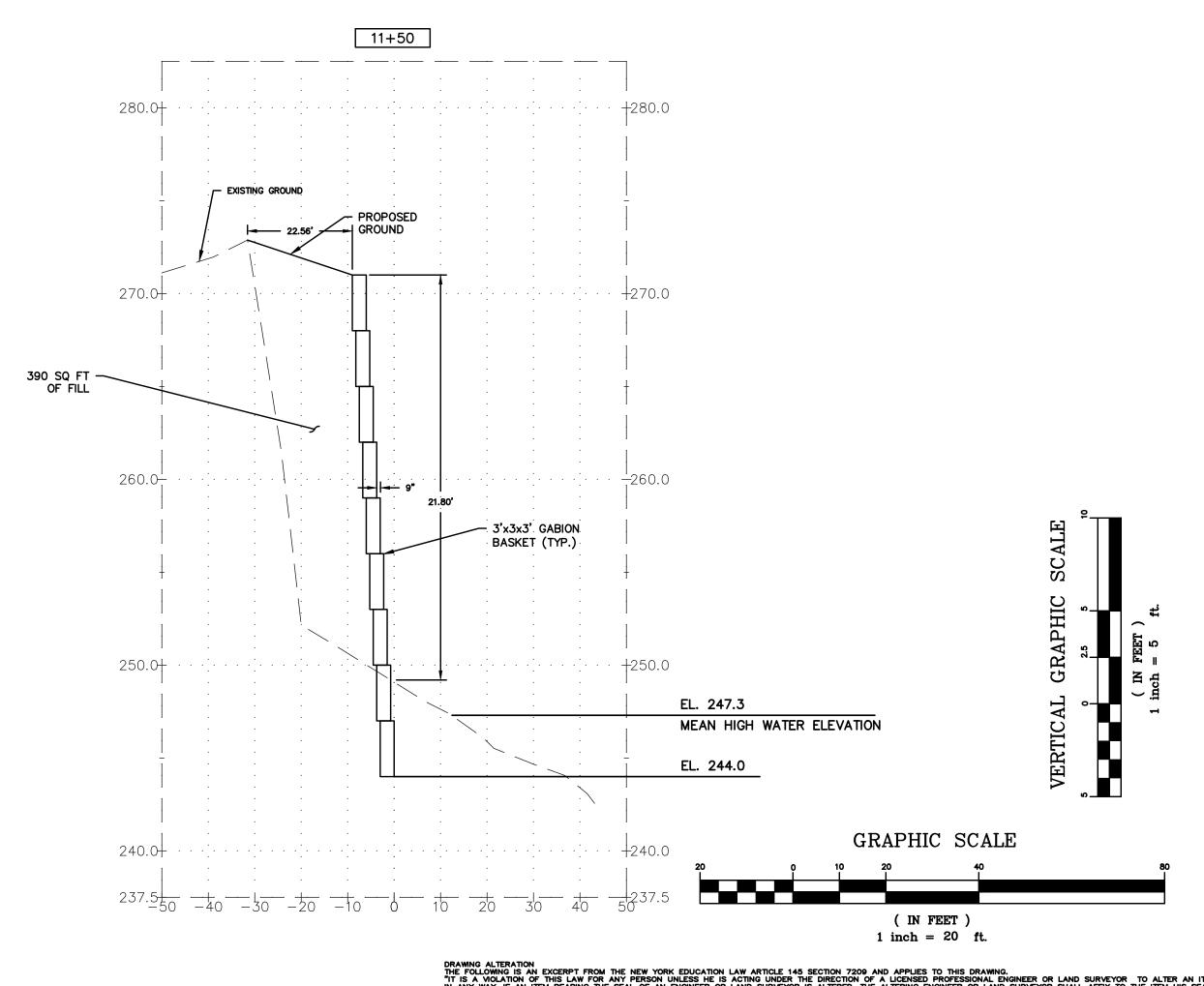
RW-9











N:\2317.20001.000\dwg\002--G-1-3 & S-1-7 (Plans & Cross Sections).dwg, 5/25/2021 1:35:25 PM, wguida

e Brigineering, Architecture & Surveying, D

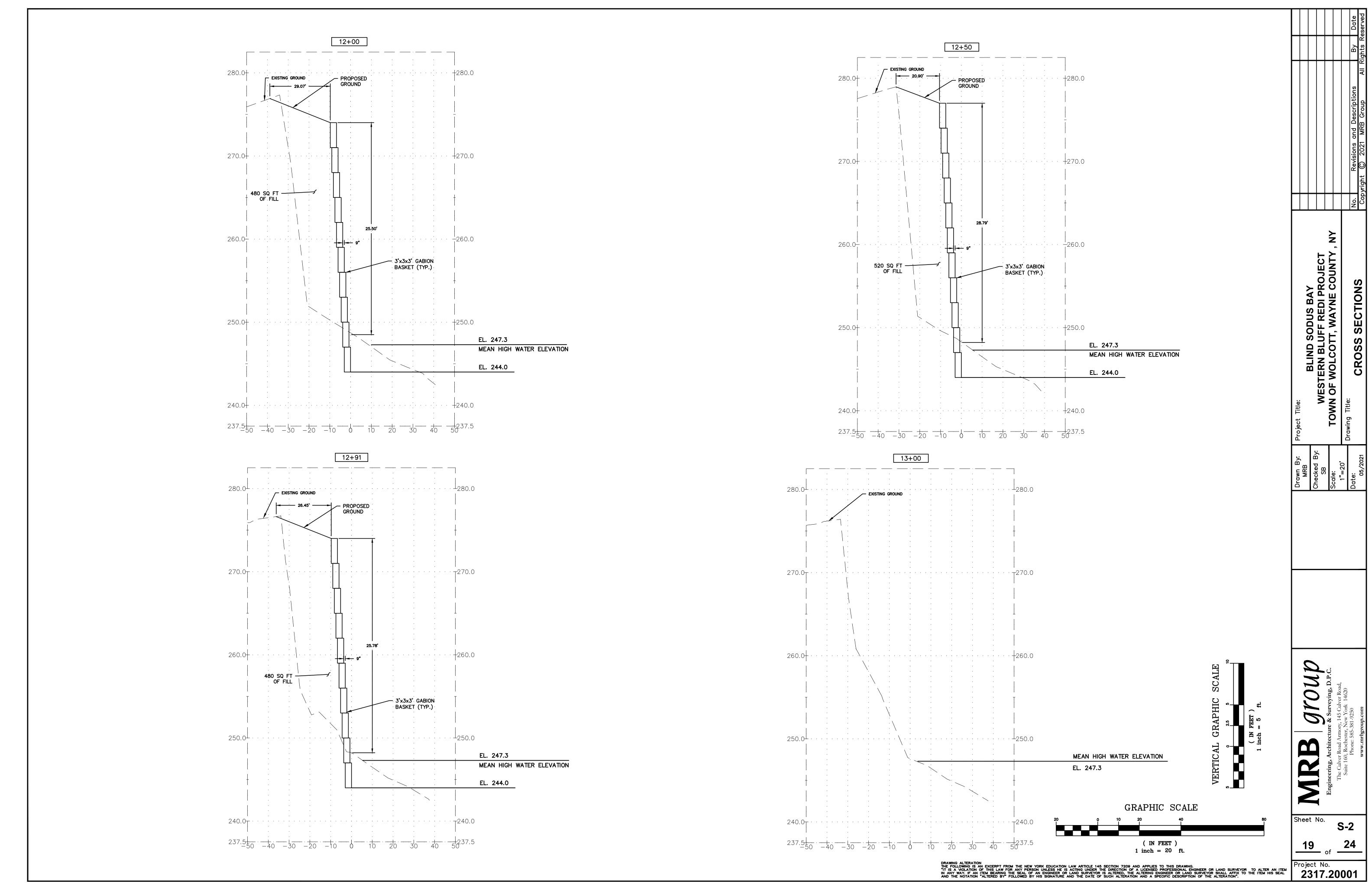
The Culver Road Armory, 145 Culver Road, Suite 160, Rochester, New York 14620
Phone: 585-381-9250

www.mrhoroun.com

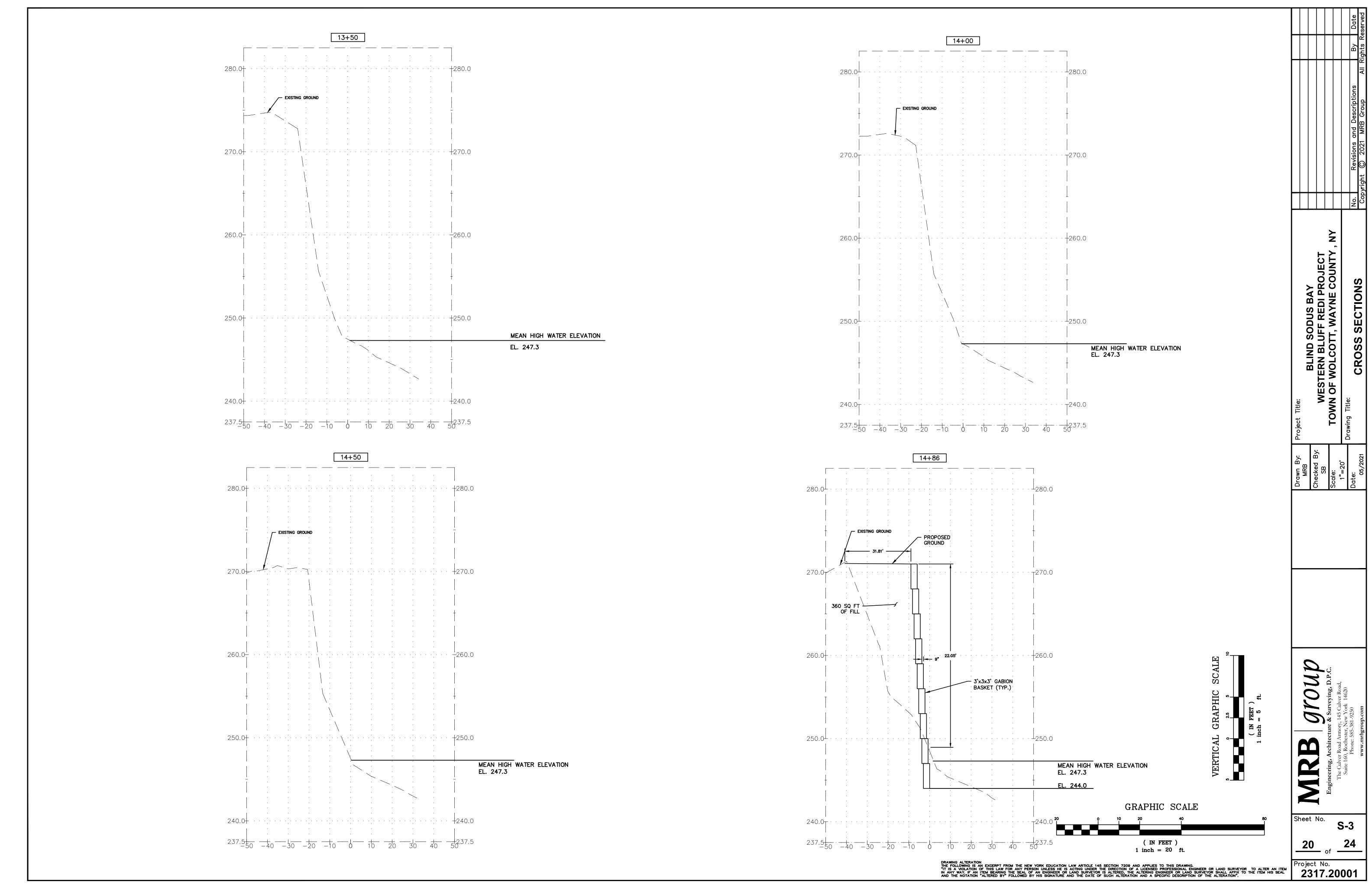
BLIND SODUS BAY WESTERN BLUFF REDI PROJECT IN OF WOLCOTT, WAYNE COUNTY

S-\_\_18\_\_ of \_\_2

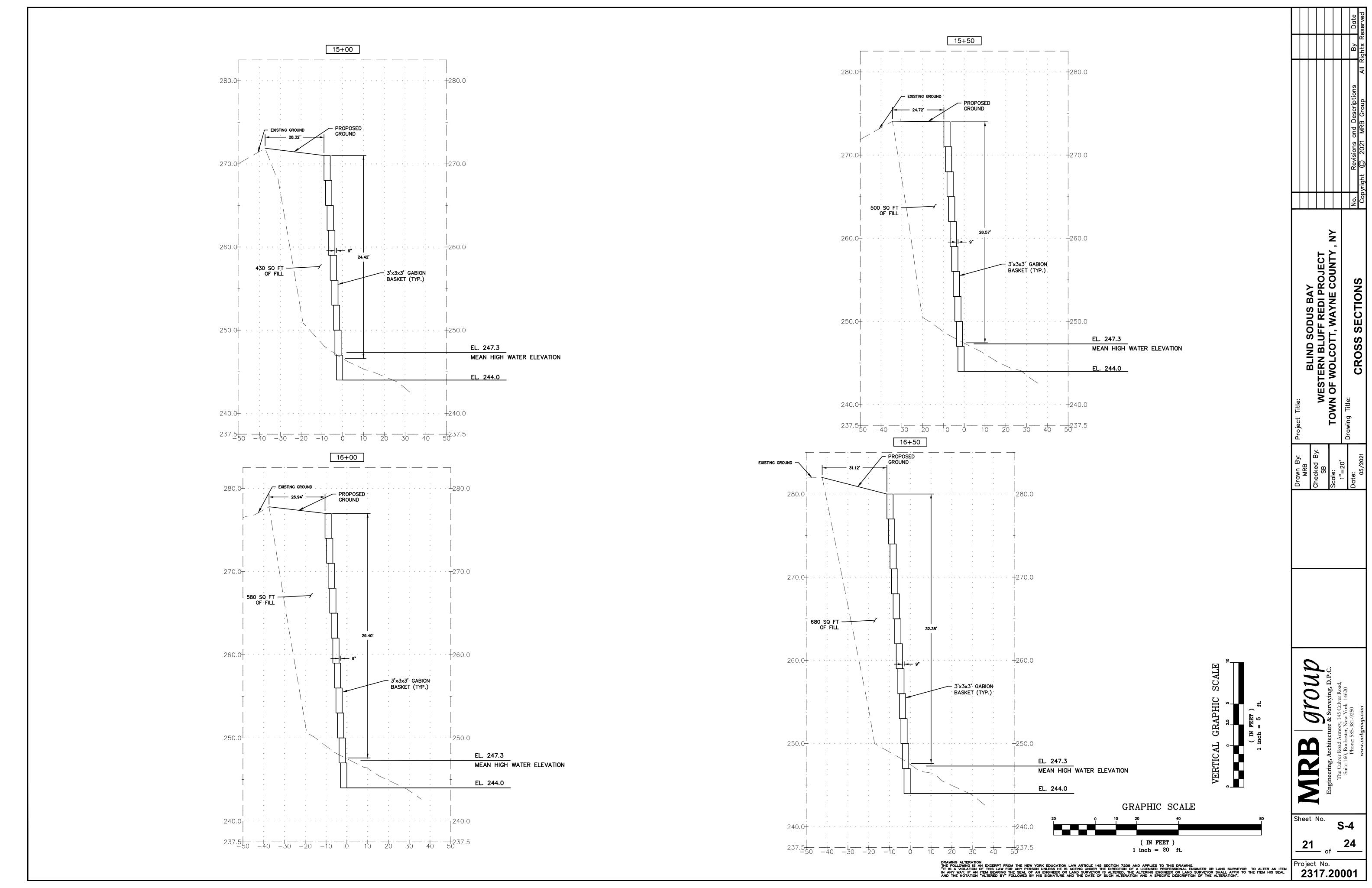
Project No. 2317.20001




N:\2317.20001.000\dwg\002--G-1-3 & S-1-7 (Plans & Cross Sections).dwg, 5/25/2021 1:35:31 PM, wguida



:\2317.20001.000\dwg\002--G-1-3 & S-1-7 (Plans & Cross Sections).dwg, 5/25/2021 1:35:39 PM, wguida

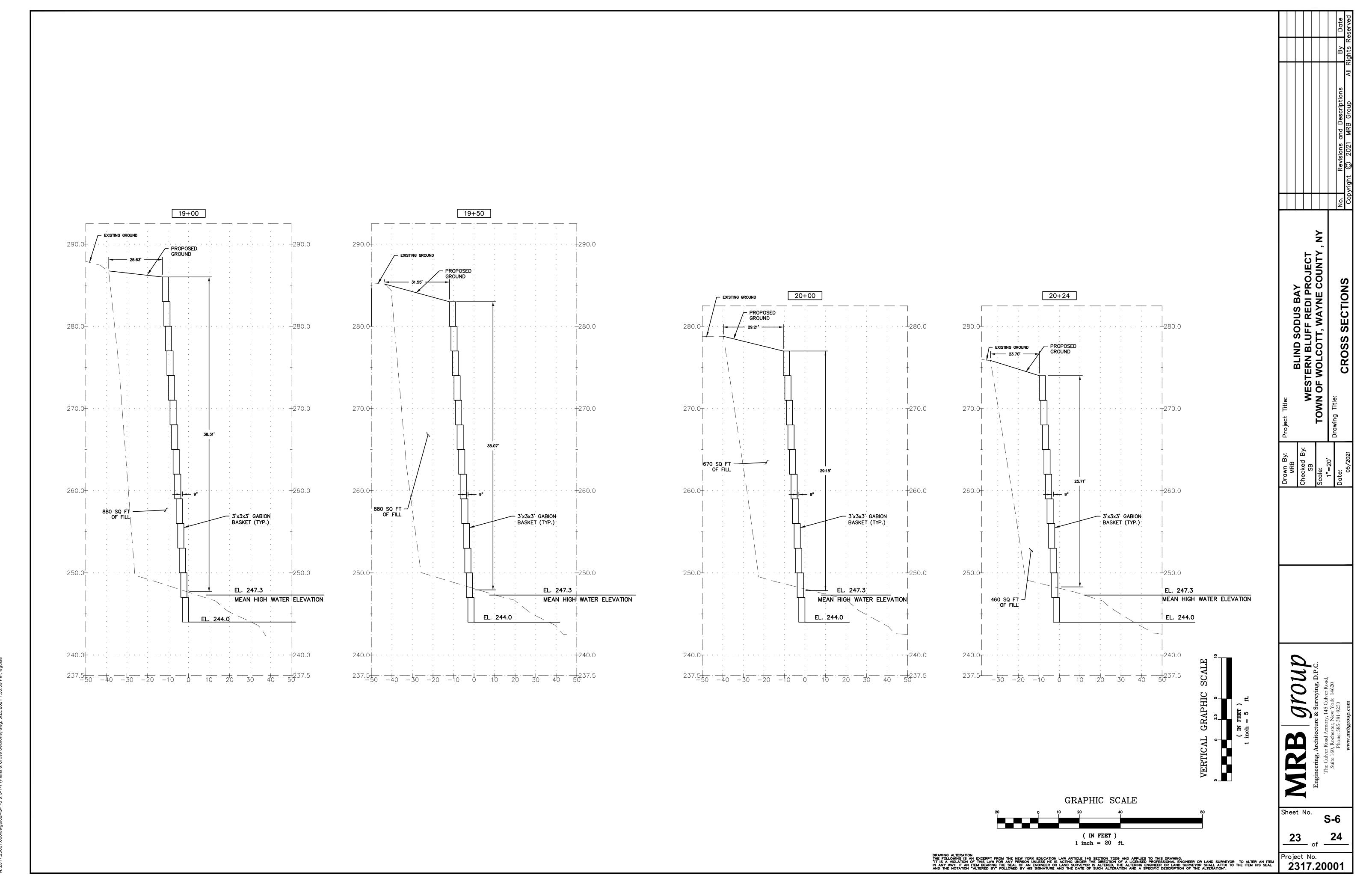


N:\2317.20001.000\dwg\002--G-1-3 & S-1-7 (Plans & Cross Sections).dwg, 5/25/2021 1:35:47 PM, wguida

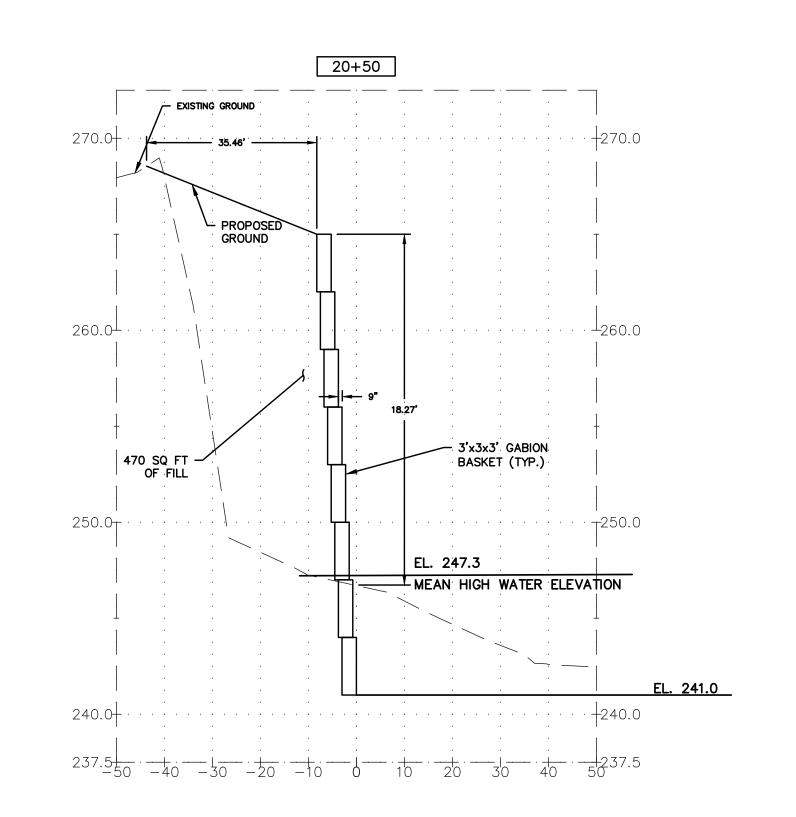


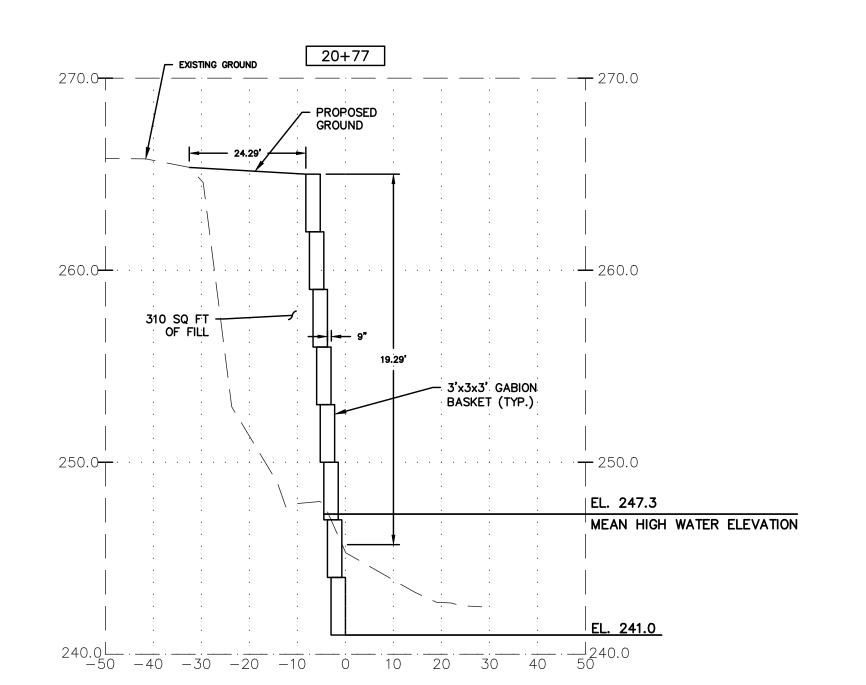
\_\_\_\_\_ of \_\_\_\_\_\_ Project No. **2317.20001** 

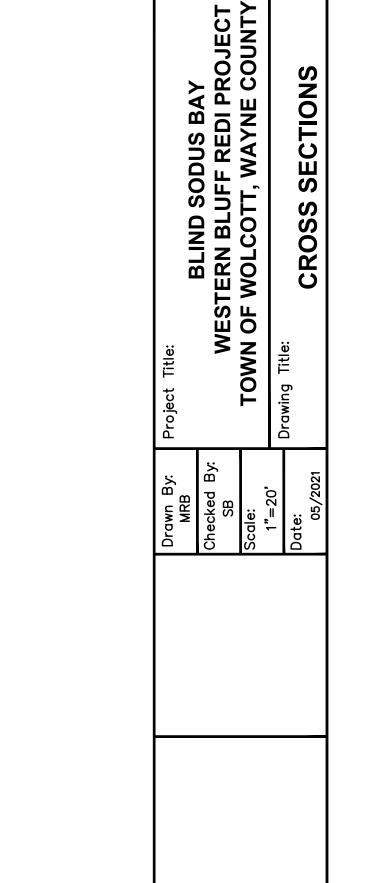
( IN FEET ) 1 inch = 20 ft.



N1/2217 20001 000\duma\000 C 1 2 9 C 1 7 (Diana 9 Cross Sadions) dura E/2E/2021 1:3E-E0 DM was ide







GRAPHIC SCALE

(IN FEET )
1 inch = 20 ft.

Sheet Solver Road Armore Solver

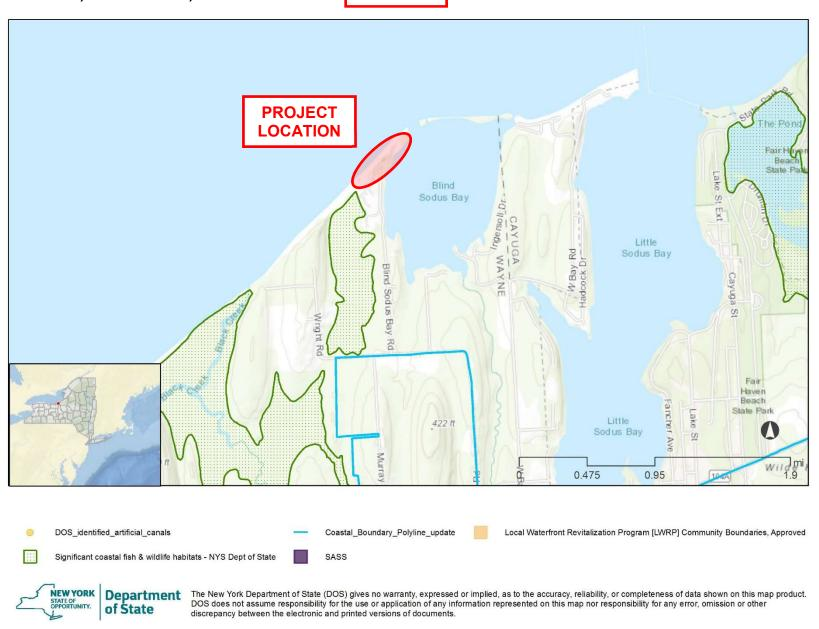
S-7

24 of 24

Project No. 2317.20001

ATION
IS AN EXCERPT FROM THE NEW YORK EDUCATION LAW ARTICLE 145 SECTION 7209 AND APPLIES TO THIS DRAWING.
ON OF THIS LAW FOR ANY PERSON UNLESS HE IS ACTING UNDER THE DIRECTION OF A LICENSED PROFESSIONAL ENGINEER OR LAND SURVEYOR TO ALTER AN ITEM BEARING THE SEAL OF AN ENGINEER OR LAND SURVEYOR IS ALTERED, THE ALTERING ENGINEER OR LAND SURVEYOR SHALL AFFIX TO THE ITEM HIS

**EXHIBIT 11** 



#### **Purpose and Need**

Implement a long-term improvement project to protect and stabilize approximately 920 LF of Lake Ontario eroded bluff shoreline, and stabilize 190 LF privately constructed timber and concrete bulkhead. The project area is located at the north end of Blind Sodus Bay Road.

In 2019, the Town of Wolcott contracted to construct a 25' tall gravity gabion revetment to stabilize a critical 190 LF section of the bluff at the terminus of Blind Sodus Bay Road (see below photographs). The project purpose was to address imminent risks to existing public utilities in close proximity of the top of slope. This project was deemed a high priority and awarded Lake Ontario — Resiliency & Economic Development Initiative (REDI) Grant funding. The project will extend the 2019 improvements both east and west to mitigate further infrastructure impacts, continued erosion, existing slope instability, and property loss along

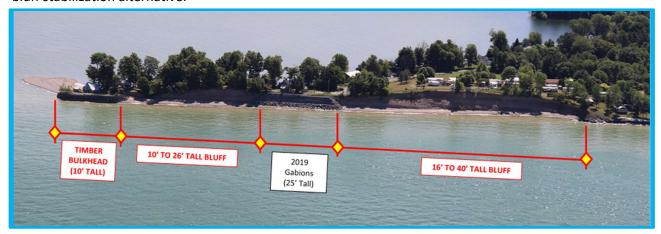
the remaining unprotected Blind Sodus Bay Western Bluff segments.





The western project limits will extend and terminate at an existing private bulkhead at 9489

Blind Sodus Bay Road. The eastern project scope includes stabilizing an existing 190 LF +/- long timber and concrete bulkhead at 9542 Blind Sodus Bay Road, and transition the bulkhead to the recommended taller bluff stabilization alternative.



**PAGE 2 OF 11** 

#### Alternatives

Shore stabilization options were developed and evaluated to address the following factors:

- Long-Term Structural Stability to protect infrastructure and minimize further property loss.
- Constructability based on site and environmental constraints
- ACOE, NYSDEC, and NYSDOS Permit and Approval Policies
- Schedule Construction can be substantially completed during a limited Fall construction window when Lake Ontario water levels are traditionally lower.
- Cost (Available Grant Construction Funds = \$3,500,000)

#### **2019 Alternative Analyses (Bluff Stabilization)**

The 2019 Blind Sodus Bay Project evaluated four alternative typical sections to stabilize approximately 190 LF of the 25' high +/-bluff. A summary of this analyses and application to the current project site conditions are presented below. The alternatives were developed following a site geotechnical investigation and topographic survey. The attached 2019 geotechnical data report (Exhibit 12.1) was further supplemented with additional subsurface investigations in 2020 (Exhibit 12.2). Both reports noted the slope foundation subsoils consist of a dense glacial till material. The design goal continues to be minimization of lake encroachment and ground disturbance below the OHWL Elevation 247.3. The 2019 alternative analyses included a variety of materials and all were determined to be structurally feasible. The alternatives included:

Alternative 1: Generally consisted of a full height stepped and battered gravity gabion wall with the bottom baskets keyed into the very stiff glacial till subsoils to resist the soil loads. The gabion footing construction excavation would be upland of the Ordinary Mean High Water Elevation of 247.3. The exposed face of the bottom four rows of gabions would be grouted to provide added protection to wave action and erosion. The alternative cost met the 2019 grant budget, and stabilization materials addressed regulatory agency policy to avoid hardened options and incorporate more natural slope stabilization solutions.

<u>Applicability</u>: The gravity gabion concept was a cost-effective solution up to a 25-foot height and site constraints. Extending the gravity wall design to the typical bluff heights along the REDI project area exceeding 25 feet tall without soil backfill reinforcement was deemed cost prohibitive.

Alternative 2: This option was a further refinement of Alternatives #3. The alternative included a 15' high standard reinforced concrete retaining wall and footer design incorporating geofoam lightweight blocks behind the wall to reduce soil loads. The reduced soil pressure loads increase the constructability and minimizes the foundation disturbance. The finished ground surface would be constructed at a stable 1:2 slope to reduce the vertical structure height at water's edge and minimize the hardened concrete wall visual appearance, but extends the construction footprint "further into the lake". The preliminary construction cost also exceeded the available 2019 budget.

<u>Applicability</u>: This alternative would be even more cost prohibitive for the taller bluff segments in the current REDI project. The alternative was not considered further.

Alternative 3: A hybrid option consisting of a shorter 6' tall reinforced concrete retaining wall supporting upper rows of large precast modular block units (Redi-Rock). The modular units will likely require a means of tie-back into the existing slope. The alternative is cost effective and meets the ACOE NP-13 disturbance thresholds, but maintaining positive drainage behind the concrete wall, and constructability of both the tie-back system and lateral shear pile into the dense glacial till may be difficult. Although the precast modular units face provides a varied texture, the option is still considered as a more hardened solution.

#### Applicability:

This alternative would be even more cost prohibitive for the taller bluff segments in the current REDI project. The alternative was not considered further.

#### Alternative 4:

An earth retention cellular confinement system. The geocells consist of a honeycomb structure that confines and stabilizes cohesionless soils. The stabilization alternative consists of two-12' high +/- tiers of geocells and tie-back system to reduce and distribute soil pressures. The base at the shoreline would be protected with extra-large heavy rip-rap. The final treatment includes installing a vegetated facing covering the retention cells for a more natural finished appearance. The global stability factor of safety for this option is the lowest of the evaluated alternatives, and constructability of the tie-back system into the existing slope would be difficult.

#### Applicability:

The cellular confinement system was deemed only cost effective with an acceptable global stability factor of safety for lower heights (< 10 feet). The REDI project existing bluff heights are significantly higher and make this option unfeasible.

Alternative 5: A fifth alternative consisting of a standard full height soldier pile and sheeting retaining wall concept was also briefly reviewed. Although this option resulted in the smallest footprint impact, it was readily apparent the high cost and difficulty to drive piles into the stiff subsoils precluded further study.

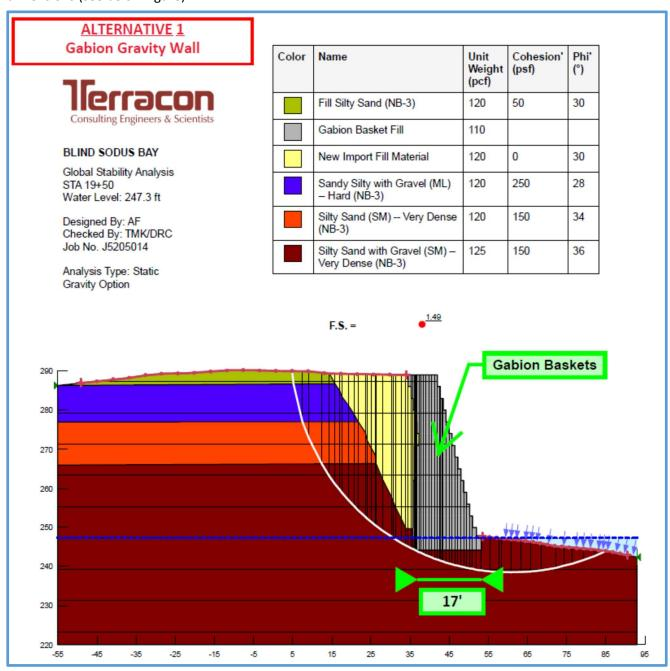
#### Applicability:

The identified negative impacts and constructability issues would be exacerbated with the REDI site conditions. The alternative was not considered further.

Alternative 1 (Gravity Gabion Wall) was the constructed 2019 alternative and deemed the best option to address long-term stability, existing site constraints, constructability, regulatory compliance, schedule, and cost.

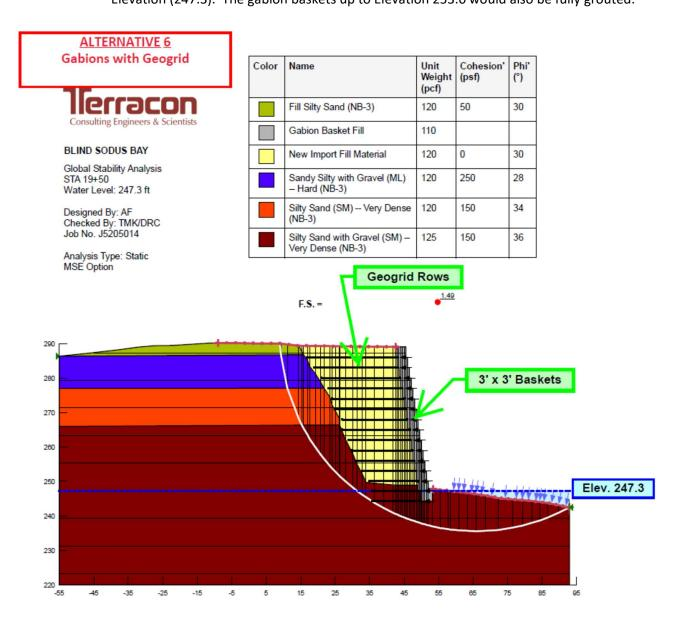
#### **Additional Alternative Analyses (Bluff Stabilization)**

Alternative 1 was the only option from the 2019 analyses that warranted further structural review based on the REDI project area site conditions. Although the gravity gabion wall concept is structurally feasible, the cost effectiveness at vertical heights over 25 feet is significantly reduced due to the excessive wall footer dimensions (see below figure).

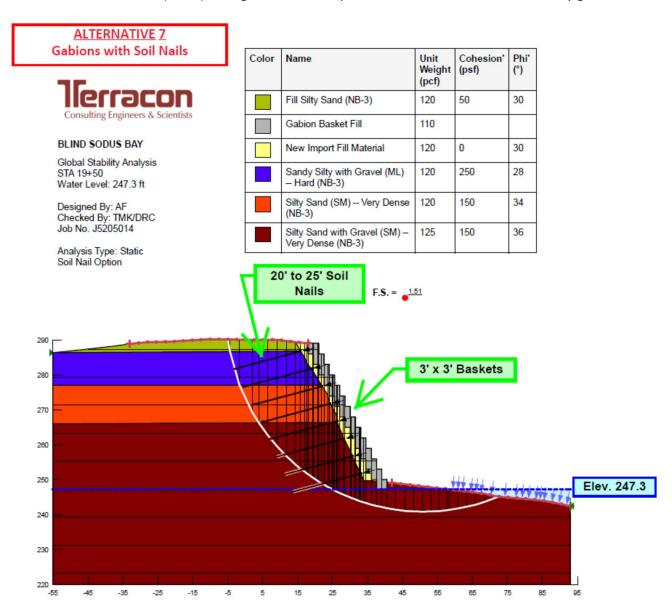


Two additional alternatives more applicable to the site conditions and taller bluff heights were also evaluated:

Alternative 6: A Mechanically Stabilized Earth (MSE) option with 3' x 3' gabion basket face. Lifts of imported select material and geogrid would be placed with each row of gabions. The gabion face would be offset from the existing bluff to permit geogrid placement behind the baskets without slope disturbance. The finished alternative would be similar in appearance to the adjacent 2019 project, and reclaim 15 to 30 feet of property at the top of slope. The design would require importing 15,000 to 20,000 CY of select material, and align the gabion face along the lake shore to minimize disturbance impacts below the Ordinary High-Water Elevation (247.3). The gabion baskets up to Elevation 253.0 would also be fully grouted.



Alternative 7: This option would have a finished 3' x 3' gabion basket face similar to Alternative 6. However, soil nailing into the existing bluff would be used to reinforce the stabilization alternative. The gabions would be constructed with a minimal offset to the existing bluff face, with 20 to 25-foot-long soil nails installed and securing the baskets. The finished alternative would be similar in appearance to the adjacent 2019 project, with very minimal reclaiming of property at the top of slope. All improvements would be constructed above the Ordinary High-Water Elevation (247.3). The gabion baskets up to Elevation 253.0 would also be fully grouted.



Alternative 8: This option would consist of sloping and/or terracing the eroded bluff further south to a maintainable and sustainable grade. The majority of the bluff ranges in height from 25 to 40 feet tall. Assuming a 1 on 3 slope, the top of bank would be relocated 75 to 120 feet further

#### **ALTERNATIVE ANALYSIS**

April 14, 2021

#### LAKE ONTARIO SHORELINE REPAIR PROJECT BLIND SODUS BAY WESTERN BLUFF TOWN OF WOLCOTT, WAYNE COUNTY, NY


south. This would impact access roads, utilities and existing structures. In addition, many of the lake side building lots along the REDI project have only 40 feet +/- in remaining width from the existing top of slope. The site constraints preclude this alternative from further evaluation.

#### **Recommendation (Bluff Stabilization)**

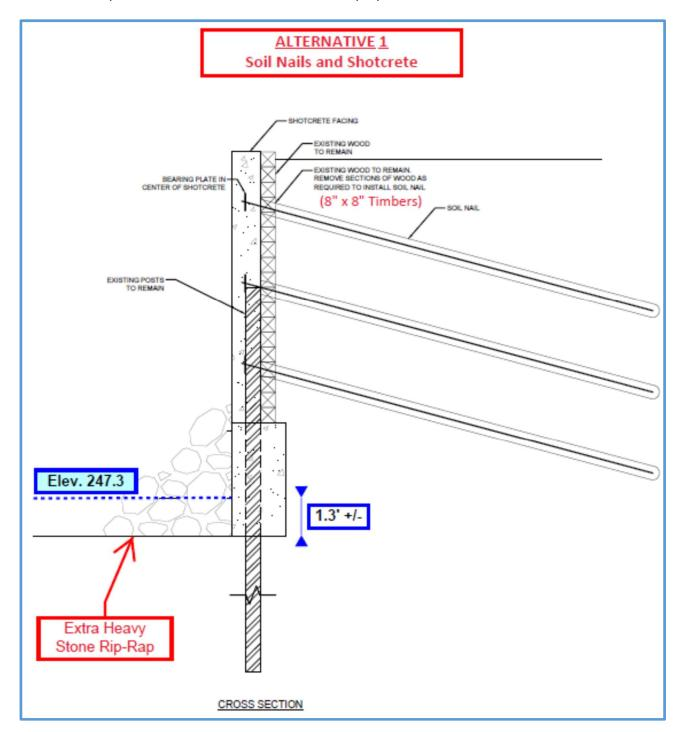
Alternative 6 is the preferred option based on the site constraints, regulatory agency and permit requirements, cost, and meeting overall project objectives.

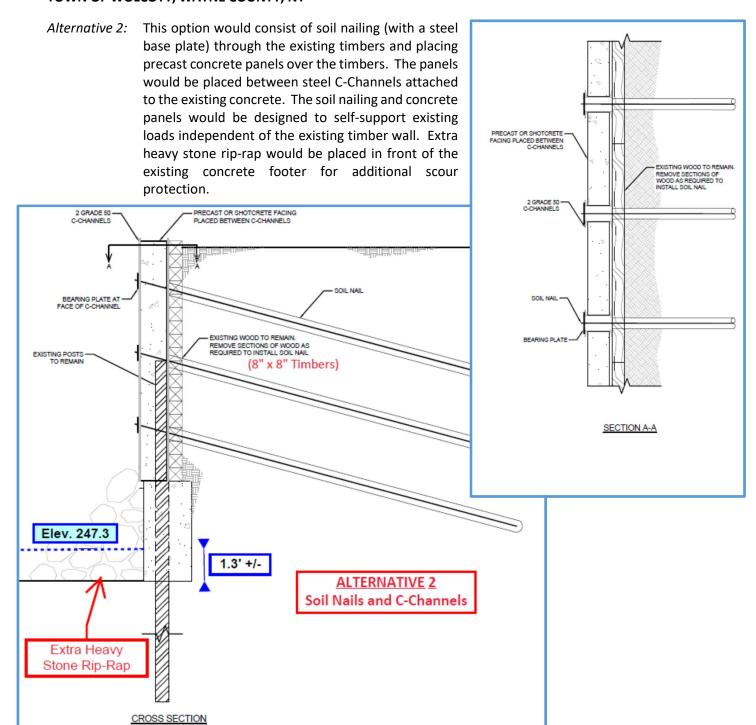
#### **Alternative Analyses (Timber Bulkhead)**

The current proposed project scope also includes evaluating feasible alternatives to stabilize approximately 190 LF long timber and concrete bulkhead located at 9542 Blind Sodus Bay Road. The privately constructed bulk head consists of 10' tall RR tie timber wall, steel vertical supports, and a concrete base. See Photo 1 for typical existing bulkhead dimensions.



Alternative 1: This option would consist of soil nailing (with a steel base plate) through the existing timbers and placing a shotcrete facing over the timbers. The soil nailing and shotcrete would be designed to self-support existing loads independent of the existing timber wall. Extra heavy stone rip-rap would be placed in front of the existing concrete footer for additional scour protection. Shotcrete rebound and overspray would have to be contained.





#### **Recommendation (Timber Bulkhead)**

The options are similar and both are feasible. Alternative 2 is the preferred option based on the site constraints, construction access, and minimal environmental impacts.



ANDREW M. CUOMO Governor ERIK KULLESEID Commissioner

March 26, 2021

Lindsey Gerstenslager District Manager Wayne County Soil & Water Conservation District 7312 Route 31 Lyons, NY 14489

Re: USACE

West Bluff REDI Project

37 West Blind Sodus Bay Road, Wolcott, Wayne County, NY

21PR01761

#### Dear Lindsey Gerstenslager:

Thank you for requesting the comments of the State Historic Preservation Office (SHPO). We have reviewed the project in accordance with Section 106 of the National Historic Preservation Act of 1966. These comments are those of the SHPO and relate only to Historic/Cultural resources. They do not include potential environmental impacts to New York State Parkland that may be involved in or near your project. Such impacts must be considered as part of the environmental review of the project pursuant to the National Environmental Policy Act and/or the State Environmental Quality Review Act (New York Environmental Conservation Law Article 8).

Based upon this review, it is the opinion of the New York SHPO that no historic properties, including archaeological and/or historic resources, will be affected by this undertaking.

If further correspondence is required regarding this project, please be sure to refer to the OPRHP Project Review (PR) number noted above.

Sincerely,

R. Daniel Mackay

Deputy State Historic Preservation Officer

Division for Historic Preservation



## United States Department of the Interior



#### FISH AND WILDLIFE SERVICE

New York Ecological Services Field Office 3817 Luker Road Cortland, NY 13045-9385 Phone: (607) 753-9334 Fax: (607) 753-9699

http://www.fws.gov/northeast/nyfo/es/section7.htm

In Reply Refer To: May 25, 2021

Consultation Code: 05E1NY00-2021-SLI-2775

Event Code: 05E1NY00-2021-E-08702

Project Name: Blind Sodus Bay Western Bluff Erosion Mitigation Project

Subject: List of threatened and endangered species that may occur in your proposed project

location or may be affected by your proposed project

#### To Whom It May Concern:

The enclosed species list identifies threatened, endangered, proposed and candidate species, as well as proposed and final designated critical habitat, that may occur within the boundary of your proposed project and/or may be affected by your proposed project. The species list fulfills the requirements of the U.S. Fish and Wildlife Service (Service) under section 7(c) of the Endangered Species Act (ESA) of 1973, as amended (16 U.S.C. 1531 *et seq.*). This list can also be used to determine whether listed species may be present for projects without federal agency involvement. New information based on updated surveys, changes in the abundance and distribution of species, changed habitat conditions, or other factors could change this list.

Please feel free to contact us if you need more current information or assistance regarding the potential impacts to federally proposed, listed, and candidate species and federally designated and proposed critical habitat. Please note that under 50 CFR 402.12(e) of the regulations implementing section 7 of the ESA, the accuracy of this species list should be verified after 90 days. This verification can be completed formally or informally as desired. The Service recommends that verification be completed by visiting the ECOS-IPaC site at regular intervals during project planning and implementation for updates to species lists and information. An updated list may be requested through the ECOS-IPaC system by completing the same process used to receive the enclosed list. If listed, proposed, or candidate species were identified as potentially occurring in the project area, coordination with our office is encouraged. Information on the steps involved with assessing potential impacts from projects can be found at: <a href="http://www.fws.gov/northeast/nyfo/es/section7.htm">http://www.fws.gov/northeast/nyfo/es/section7.htm</a>

Please be aware that bald and golden eagles are protected under the Bald and Golden Eagle Protection Act (16 U.S.C. 668 *et seq.*), and projects affecting these species may require development of an eagle conservation plan (<a href="http://www.fws.gov/windenergy/eagle\_guidance.html">http://www.fws.gov/windenergy/eagle\_guidance.html</a>). Additionally, wind energy projects should follow the Services wind

energy guidelines (<a href="http://www.fws.gov/windenergy/">http://www.fws.gov/windenergy/</a>) for minimizing impacts to migratory birds and bats.

Guidance for minimizing impacts to migratory birds for projects including communications towers (e.g., cellular, digital television, radio, and emergency broadcast) can be found at: <a href="http://www.fws.gov/migratorybirds/CurrentBirdIssues/Hazards/towers/towers.htm">http://www.fws.gov/migratorybirds/CurrentBirdIssues/Hazards/towers/towers.htm</a>; <a href="http://www.fws.gov/migratorybirds/CurrentBirdIssues/Hazards/towers/comtow.html">http://www.fws.gov/migratorybirds/CurrentBirdIssues/Hazards/towers/comtow.html</a>.

We appreciate your concern for threatened and endangered species. The Service encourages Federal agencies to include conservation of threatened and endangered species into their project planning to further the purposes of the ESA. Please include the Consultation Tracking Number in the header of this letter with any request for consultation or correspondence about your project that you submit to our office.

#### Attachment(s):

Official Species List

## **Official Species List**

This list is provided pursuant to Section 7 of the Endangered Species Act, and fulfills the requirement for Federal agencies to "request of the Secretary of the Interior information whether any species which is listed or proposed to be listed may be present in the area of a proposed action".

This species list is provided by:

New York Ecological Services Field Office 3817 Luker Road Cortland, NY 13045-9385 (607) 753-9334

### **Project Summary**

Consultation Code: 05E1NY00-2021-SLI-2775 Event Code: 05E1NY00-2021-E-08702

Project Name: Blind Sodus Bay Western Bluff Erosion Mitigation Project

Project Type: LAND - PRESERVATION

Project Description: Along the shoreline of Lake Ontario, at the end of West Blind Sodus Bay

Road, Wolcott, NY 14490, about 1020 lf of bluff face is eroding at 20-30 feet annually with 12 properties, 3 utilities and local access to these properties are at risk for complete loss. Since 2018, over 45 trees have been lost over the 28-35' embankment and an estimated 2 acres of land. The fall of 2019, 220 lf of the area was protected to immediately stop the erosion to a sewer line. This project is an extension of that project and will potentially be implemented in the fall of 2021. This is part of the

NYS REDI program.

#### **Project Location:**

Approximate location of the project can be viewed in Google Maps: <a href="https://www.google.com/maps/@43.3405358,-76.7348807328083,14z">https://www.google.com/maps/@43.3405358,-76.7348807328083,14z</a>



Counties: Wayne County, New York

### **Endangered Species Act Species**

There is a total of 0 threatened, endangered, or candidate species on this species list.

Species on this list should be considered in an effects analysis for your project and could include species that exist in another geographic area. For example, certain fish may appear on the species list because a project could affect downstream species.

IPaC does not display listed species or critical habitats under the sole jurisdiction of NOAA Fisheries<sup>1</sup>, as USFWS does not have the authority to speak on behalf of NOAA and the Department of Commerce.

See the "Critical habitats" section below for those critical habitats that lie wholly or partially within your project area under this office's jurisdiction. Please contact the designated FWS office if you have questions.

1. <u>NOAA Fisheries</u>, also known as the National Marine Fisheries Service (NMFS), is an office of the National Oceanic and Atmospheric Administration within the Department of Commerce.

#### **Critical habitats**

THERE ARE NO CRITICAL HABITATS WITHIN YOUR PROJECT AREA UNDER THIS OFFICE'S JURISDICTION.



#### STRUCTURAL ARCHAEOLOGICAL ASSESSMENT FORM (SAAF) Supplement to the Joint Application Form

#### PART 1 - APPLICANT COMPLETES

		APPLICANT	INFORMATION		
1. Applicant Name:	Wayne County So	I and Water Conservation	on District		
2. Applicant Addres	s: 7312 Route 31,	_yons, <b>N</b> Y 14489			
		PROJECT	INFORMATION		
3. Project/Facility N	ame: REDI - Blind	Sodus Bay Western Bl	uff		
4. Project/Facility L	ocation: North ten shoreline		dus Bay Road, Wolcott NY 145	590 at the Lake Ontari	o
5. Is the proposed p Register of Historic		co, or does it contai	n a building or structure	listed in the State Yes	or National No
6. Are there any bu	ildings or structu	res 50 years old or	older adjacent to or with	nin the proposed p	oroject area?
If the answer to qu (use attachments if		6 is yes, provide the	following information fo	or each building ar	nd structure
a. Name of str	ucture: Livingstor	Parcel and DeLuca Pa	rcel		
		y Road (Livingston Parc y Road (DeLuca Parcel)			
c. Type of stru	ıcture (ex. house	, outbuilding, barn,	bridge, dam, ruins): Botl	h are "Seasonal Resid	ences"
d. Approximat	e age or date of	construction: <sub>Living</sub>	ston = 1940; DeLuca = 1965		
7. Might the propo State or National R			al/visual) upon any build old or older?	lings or structures Yes	listed in the No
If yes, describe brie	efly (use attachm	ents if necessary):			

Date: 5/25/21

8. Provide photographs of every building and structure that may be impacted by the project as described i
number 7, on the opposite side of this page. The following standards are recommended:

- Minimum of 2 photographs
- Photographs must be 3.5" x 5" in size or larger
- Photos must be clear and focused
- Digital photographs must be printed on photo paper and be produced at a printer setting of a minimum of 600 dpi
- Clearly label photos so it is obvious what is being illustrated; key photos to map or plan, if possible

building as possible. Be sure the structure is not partially or fully blocked by trees or other obstructions
<ul> <li>Photo 2: show relationship of building or structure to roadway or surroundings</li> </ul>
9. Has the land within the proposed project area been previously disturbed or altered (excavated, landscaped, filled, utilities installed)?
If yes, describe briefly, including depth of disturbance (use attachments if necessary):
The property owner previously constructed a 10 foot tall +/- timber and concrete bulkhead to protect their parcel from lake erosion along the eastern project limits. The existing bulkhead will remain and be upgraded.
10. Approximate percentage of proposed project area with slopes:  • 0-10% %
• 10-15%%
• 15% or greater%
11. Approximate percentage of proposed project site with the following drainage characteristics:
• Well drained%
<ul> <li>Moderately well drained</li> </ul>
• Poorly drained 55%
Prepared By (Print or type name): Lindsey M. Gerstenslager

Signature:

# PART 2 – DEPARTMENT OF ENVIRONMENTAL CONSERVATION (DEC) COMPLETES

APPLICANT/PROJECT INFORMATION

1.Applicant Name:				
2. Project/Facility Name:				
3. DEC Number:				
	BUILDINGS AND STR	UCTURES		
4. Might the proposed project has State or National Register of History			s or structures Yes	listed in the No
If yes, DEC must consult with the request a determination of eligible project impact. Include information of this form.	lity for the State Register of	Historic Places and/	or comments re	garding
	ARCHAEOLOGICA	L SITES		
5. Does the proposed project are Archaeological Inventory Map?	a coincide with a circle, squ	are or stippled area o	on OPRHP's Stat	ewide No
6. Is the proposed project area or (ex: documented reports of known				een provided No
If yes, what is the nature and sou	rce of information?			
7. Is the proposed project area a	oparently undisturbed?		Yes	No
8. Will the proposed action inclu-	de a physical disturbance of	the project area?	Yes	No
9. Is the slope in the area charac	teristically less than 15% (ur	nless on limestone/fli	nt escarpments Yes	)? No

DEC SECTION CONTINUES ON REVERSE SIDE

10. Is the proposed project area characteristically moderately well or well drained? Yes No							
applica		of or the lin	an archeological surve k to the <i>State Histori</i> d				
	answer to 5 is n ant perform an		ers to 6-10 are yes, D cal survey.	EC must consult wit	h OPRHI	P before requi	ring that the
			RESULTS OF	EVALUATION			
	SHPA-1	No building	s, structures or archa	eological sites iden	tified at	the project lo	cation.
	SHPA-2	Buildings, structures or archaeological sites identified, but no impacts will occur, no survey required. No further cultural resources review required.				occur, no	
		Consultatio	n by DEC with OPRHI	Prequired.		Structures	
						Archaeology	
		Archaeolog	ical survey required.				
Prepar	red by:				I	Date:	

RESET PART 2

